

Wednesday, May 1, 2019

- 8:30 A.M. Drainage
 VIEW REGULAR DRAINAGE MEETING AGENDA
 Courthouse Large Conference Room
- 2. 10:00 A.M. Call To Order Courthouse Large Conference Room
- 3. Pledge Of Allegiance
- 4. Approval Of Agenda
- 5. HVAC Project Update
- 6. Approval Of Minutes

Documents:

04-24-2019 MINUTES.PDF

7. Approval Of Claims For Payment

Documents:

VENDOR PUBLICATION REPORT 5-1-2019.PDF

8. Utility Permits & Secondary Roads Department

Documents:

IOWA DOT UTILITY PERMIT 5-1-2019.PDF AUREON UTILITY PERMIT 5-1-2019.PDF

9. Change Of Status: Secondary Roads Department

Documents:

ENGINEER CHANGE OF STATUS - SHINDELAR.PDF ENGINEER CHANGE OF STATUS - STANISH.PDF

10. Resolution To Revise Hardin County 2019 Five Year Road Program

Documents:

RESOLUTION TO REVISE HARDIN COUNTY 2019 FIVE YEAR ROAD PROGRAM.PDF

11. Review & Consider Final Plans For Granular Surfacing

Project Number FM-C042(103)—55-42

Documents:

42-C042-103 FINAL PLANS.PDF

12. Resolution: Set Time & Date For Public Hearing On County Road Vacation U Avenue, Section 8, Union Township

Documents:

RESOLUTION FOR ROAD VACATION PUBLIC HEARING.PDF

13. Change Of Status: Conservation Department

Documents:

CONSERVATION CHANGE OF STATUS.PDF

14. Proclamation: Mental Health Month - May 2019

Documents:

MENTAL HEALTH MONTH PROCLAMATION.PDF

15. Public Comments

Documents:

HARDIN COUNTY POLICY FOR PUBLIC COMMENT.PDF

- 16. Other Business
- 17. Adjournment
- 10:30 A.M. Meeting With Tom Schuetz, Group Services
 RE: Employee Health Insurance
 Courthouse Large Conference Room

HARDIN COUNTY BOARD OF SUPERVISORS MINUTES – APRIL 24, 2019 WEDNESDAY - 10:00 A.M. COURTHOUSE LARGE CONFERENCE ROOM

Vice-Chair Lance Granzow called the meeting to order. Also present were Supervisor BJ Hoffman, Darrell Meyer, Curt Groen, Dave Dunn, Micah Cutler, Megan DiCesare, Dave McDaniel, Taylor Roll, Donna Juber, Angela De La Riva, Lori Kadner, and Nancy Lauver. Chair Reneé McClellan was absent.

The Pledge of Allegiance was recited.

Hoffman moved, Granzow seconded to approve the agenda as posted. Motion carried.

HVAC Project Update:

Supervisors Granzow and Hoffman provided a brief update on the HVAC project.

Hoffman moved, Granzow seconded to approve the minutes of April 17, 2019 and April 15, 2019. Motion carried.

Hoffman moved, Granzow seconded to approve the April 24, 2019 claims for payment. Motion carried.

Utility Permits:

Hoffman moved, Granzow seconded to approve the utility permit application submitted by Heart of Iowa Communications Cooperative for the purpose of installing fiber optic cable north along Q Avenue to 170th Street, then east along 170th Street, located in Sections 10 & 11, Jackson Township. Motion carried.

Secondary Roads Department: None.

Hoffman moved, Granzow seconded to set Thursday, May 30, 2019 at 10:00 a.m., Courthouse Large Conference Room, for the FY 2019 Budget Amendment. Roll Call Vote: "Ayes" Hoffman and Granzow. "Nays" None. Absent: McClellan. Motion carried.

Hoffman moved, Granzow seconded to approve the resignation of Dalton Miller, Sheriff's Office, effective June 6, 2019. Motion carried.

Hoffman moved, Granzow seconded to approve the discharge of Cassidy Larsen, Sheriff's Office, effective April 22, 2019. Motion carried.

Hoffman moved, Granzow seconded to approve the hiring of Landon Boomsma, Roadside Vegetation Intern, IRVM Department, temporary/seasonal part-time, effective 5/20/2019 at \$13.00/hour. Motion carried.

Hoffman moved, Granzow seconded to approve the hiring of Hannah Smith, Roadside Vegetation Intern, IRVM Department, temporary/seasonal part-time, effective 5/13/2019 at \$13.00/hour. Motion carried.

Hoffman moved, Granzow seconded to appoint Judy Spree as representative to Greenbelt Home Care's role in the transition team, effective immediately. Motion carried.

Public Comments: None.

Other Business: None.

Hoffman moved, Granzow seconded to adjourn. Motion carried.

Lance Granzow, Vice-Chair

Board of Supervisors

Jessica Lara
Hardin County Auditor

Aaron Clemons Construction	\$648.49
Access Systems Leasing	\$184.37
Ackley Public Library	\$715.65
Alliant Fragge	\$1,326.57
Alliant Energy ArchiveSocial	\$1,424.50 \$2,388.00
Bauer Built Tire	\$2,300.00 \$2,572.80
Beth Shanks	\$101.50
Boulder Contracting, LLC	\$40,048.39
CBM Food Service	\$3,836.11
Century Laundry Distributing	\$379.75
CenturyLink	\$16.19
CenturyLink	\$1,114.26
City of Ackley	\$97.20
City of Eldora	\$1,715.49
City of lowa Falls	\$2,115.12
City of New Providence	\$30.68
Clint J Reents Connie J Mesch	\$150.00
Creps & Abels Funeral Home Inc	\$50.00 \$500.00
Dale Howard	\$61.54
DCI - SOR	\$180.00
Don's Truck Sales Inc	\$328.67
Fast Lane Motor Parts LLC	\$105.20
Fillenwarth Beach	\$823.20
Frank Dunn	\$3,196.00
Franklin County Sheriff	\$45.44
Galls Incorporated	\$35.99
Greenbelt Home Care	\$14,666.70
Hardin Co Agriculture Soc	\$12,000.00
Hardin County Sheriff	\$9,031.00
Holiday Inn & Suites	\$584.64
Holiday Inn Des Moines Airport Hubbard Co-op Telephone Assn	\$732.48 \$482.00
Hubbard Public Library	\$1,277.28
Interstate Batteries	\$272.96
Iowa Regional Utilities Assoc.	\$52.31
James D Holmes	\$26.67
Knight's Sanitation	\$163.00
Koochiching County Sheriff's Office	\$45.00
Linn County Sheriffs Office	\$37.56
Mail Services LLC Marla Kay Williams	\$535.19 \$222.10
Martin Marietta Aggregate	\$23,991.36
McDowell & Sons Contractors	\$330.00
Midland Power Cooperative	\$63.99
Mitchell P Mosch	\$150.00
Molly Meyer, RPR, CSR	\$651.00
NAPA Auto Parts	\$4.98
Nicholas Whitmore	\$500.00
Owens King	\$76.80
Petroblend Pinecrest Mobile Home Park	\$480.60 \$345.00
Priority Dispatch	\$345.00 \$40.10
Racom Corporation	\$57.30
Radcliffe Public Library	\$1,496.18
RC Systems- Waterloo Office	\$1,438.75
Reliable1	\$243.48
Sadler Power Train Inc	\$376.60
Shield Pest Control	\$90.00
Speck Electric	\$669.08
Staples	\$564.07
Steamboat Rock Library	\$948.80
Storey Kenworthy Storey Kenworthy	\$44.70 \$3.692.99
Theresa A. Ritland	\$3,692.99 \$120.00
Times Citizen	\$436.16
Transit Works	\$95.17
Union Public Library	\$1,404.85
VISA	\$1,621.82
Walmart Community	\$361.72
Windstream Communications	\$912.98

Grand Total \$145,528.48



APPLICATION AND AGREEMENT FOR USE OF HIGHWAY RIGHT-OF-WAY FOR UTILITIES ACCOMMODATION

Permit Number	lumber Highway Number					ounty		
DOT Project Number						lardin	/Completi	on Dot
DOT Project Number RP-520-5(4)16-42						xpiration/	Completi	on Dai
APPLICANT (INDIVIDUAL (OR COMPANY)							
First Name	or com ant)	Middle Initial	Last Name		Pi	hone Nu	mber	Ext.
leff			Klocko			15-830-0		
Company Name		ļ	!			hone Nu	mber	Ext
Aureon					Sa	ame		
Street Address 1760 Office Plaza Drive	Courth			City/Town			ZIP Cod	е
	South		Const	West Des Moines		IA	50266	
e-Mail Address eff.klocko@aureon.com			N/A	ndary e-Mail Address				
nd further described as follows: The installation shall conditional bore and plow obeen acquired. Fiber count	ows. sist of: of (1)-1.25" HDPE cond	luit containing (er cable. Construction sh	all commence	e as soon	as all perm	nits hav
nd further described as follows: The installation shall conditional bore and plow obeen acquired. Fiber count	ows. sist of: of (1)-1.25" HDPE cond	luit containing (er cable. Construction sh	all commence	e as soon	as all perm	nits hav
Approval is hereby requested and further described as follows: The installation shall condition to Directional bore and plow observations. And shall be located as slaccommodation Policy for MORK SITE LOCATION.	sist of: of (1)-1.25" HDPE conditions to be 96ct single modern and the detailed resubmittal of detailed	luit containing (de armored fibe	hereto. (See	er cable. Construction she diplans for actual route. The construction of the construct	all commence Traffic control	e as soon and TC-1 an	as all perm d TC-202	nits hav
Ind further described as followed installation shall conditional bore and plow open acquired. Fiber count used. Ind shall be located as slaccommodation Policy for VORK SITE LOCATION The proposed work as described.	sist of: of (1)-1.25" HDPE conditions to be 96ct single modern in the detailed resubmittal of detailed scribed above is located.	luit containing (de armored fibe	hereto. (See nents. See Sec	current lowa Departmetion 115.8 (3).) http://w	all commence Traffic control	e as soon and a soon a s	as all perm d TC-202	nits hav
nd further described as followed installation shall condition of the installation shall condition of the installation shall be een acquired. Fiber count is ed. Indicate the shall be located as shall be located as shall be commodation Policy for the proposed work as described in the proposed work as described.	nown on the detailed r submittal of detailed scribed above is loca	plan attached plan requirented in Section Highway No.	hereto. (See nents. See Sec	current lowa Departmetion 115.8 (3).) http://w	all commence Traffic control	e as soon and the	as all perm d TC-202	nits have to be
nd further described as followed installation shall condition of the installation shall condition of the installation shall be een acquired. Fiber count is ed. Indicate the shall be located as shall be located as shall be located as shall commodation Policy for VORK SITE LOCATION the proposed work as designed ange 21W direction) from @ H Available to the installation of the proposed work as designed and the shall be located as shall be locat	nown on the detailed r submittal of detailed scribed above is loca on e. and Hwy. 20 in Ha	plan attached plan requirented in Section Highway No.	hereto. (See nents. See Sec	current lowa Department on 115.8 (3).) http://w	all commence Traffic control nent of Tran ww.iowadot.ge	e as soon and a soon a soon and a soon a soon a soon and a soon a soon a soon a soon a soon and a soon	as all perm d TC-202 on Utility pdfs/Utility proposed	nits have to be
Ind further described as followed installation shall condition on Directional bore and plow obeen acquired. Fiber count used. Indicate the shall be located as shall be located as shall be commodation Policy for the shall be located as shall be l	nown on the detailed r submittal of detailed scribed above is loca on e. and Hwy. 20 in Ha	plan attached plan requirented in Section Highway No.	hereto. (See nents. See Sec	current lowa Departmetion 115.8 (3).) http://w	all commence Traffic control ment of Tran ww.iowadot.go	e as soon and a soon a soon and a soon a soon a soon and a soon a soon a soon a soon and a soon a soon a soon a soon a soon and a soon a	as all perm d TC-202	nits have to be

be provided to the public upon request.

The utility company, corporation, applicant, permit holder or licensee, (hereinafter referred to as the Permit applicant) agrees with the lowa Department of Transportation (hereafter referred to as the Department) that the following stipulations and those special requirements as listed on this document shall govern under this permit after it is approved by the Department.

A. General

- 1. The installation shall meet the requirements of local municipal, county, state, and federal franchise rules and regulations, regulations and directives of the Iowa State Commerce Commission; the Iowa Department of Natural Resources, all rules and regulations of the Department and any other laws or regulations applicable.
- 2. The Permit Holder shall be fully responsible for any future adjustments of the facilities within the established highway right-of-way caused by highway construction or maintenance operations.
- 3. As per Section 115.8(8) of the Utility Accommodation Policy, As-Built plans are due within 90 days after completion of construction, the utility owner shall submit to the district representative an as-built plan.
- 4. The work described in this permit shall be completed as proposed in compliance with the stipulations and special requirements within one year from the date Department approval is received for said request. Failure on the part of the Permit Holder to abide by the stipulations or in constructing the work described as stipulated and within the time frame stated shall render this agreement and request null and void. The Permit Holder also agrees to save the State of Iowa and the Department harmless of any damages or losses that may be sustained by any person, or persons, on account of the conditions and requirements of this agreement.
- 5. Non-compliance with any of the terms of the Department's policy, permit, or agreement, may be considered cause for shut-down of construction operations, revocation of the permit, or withholding of relocation reimbursement and/or withholding of future application approvals until compliance is confirmed. The cost of any work deemed necessary to be performed by the State in removal of noncomplying construction will be assessed against the Permit Holder.

B. Construction and Maintenance

- 1. The location, construction and maintenance of the utility installation covered by this application shall be in accordance with the current Department's Utility Accommodation Policy. http://www.iowadot.gov/traffic/pdfs/UtilityPolicy.pdf
- 2. Before beginning any work in the highway right-of-way, it is the responsibility of the Permit Holder to obtain an easement from the drainage district if necessary. The Department assumes no responsibility for advising the Permit Holder of each location of a drainage district crossing. It is the Permit Holder's responsibility to locate these crossings and obtain any necessary easements or permission from the drainage district. See Code of lowa, Chapter 468 for additional information.
- 3. A copy of the approved permit shall be available on the job site at all times for examination by Department personnel.
- 4. Operations in the construction and maintenance of this utility installation shall be carried on in such a manner as to cause minimum interference to or distraction of traffic on said highway.
- 5. Traffic protection shall minimally be in accordance with Part VI of the current Manual on Uniform Traffic Control Devices for Streets and Highways. The applicant shall be responsible for correctly using traffic control devices including signs, warning lights, and channelizing devices as needed while work is in progress or the clear zone is impacted. Flagging operations are the responsibility of the applicant. The Department's TC XXX Series Standards are the preferred traffic control specification plans.

http://www.iowadot.gov/design/stdplne_tc.htm

- 6. The applicant shall seed and mulch all disturbed areas within the highway right-of-way and shall be responsible for the vegetative cover until it becomes well established. Any surfaced areas such as driveways or shoulders and sodded waterways and plantings which are disturbed shall be restored to their original condition. Any damage to any other underground facilities during installation shall be repaired at the permit holder's expense.
- 7. All personnel in the highway right-of-way shall wear ANSI 107 Class 2 apparel at all times when exposed to traffic or construction equipment.
- 8. As per Policy Section 115.4(9) parking or storage in the clear zone is prohibited. When not in actual use, vehicles, equipment and materials shall not be parked or stored within the clear zone or median.
- 9. Unless specifically noted in Special Requirements section, all work performed within the right-of-way shall be restricted to 30 minutes after sunrise to 30 minutes before sunset.
- 10. Pedestals shall be placed within 12 inches of the right-of-way line.
- 11. All above and below ground appurtenances (pedestals, hydrants, drains, accesses, etc.) shall be marked with high visibility posts and signs. The minimum height requirement for the signs shall be 5 foot. Urban Roadway Sections may be exempted with department approval.

C. Liability

- 1. To the extent allowable by law, the Permit Holder agrees to indemnify, defend, and hold the Department harmless from any action or liability arising out of the design, construction, maintenance, placement of traffic control devices, inspection, or use of the Permit Holder's facilities. This agreement to indemnify, defend, and hold harmless applies to all aspects of the Department's application review and approval process, plan and construction reviews, and funding participation.
- 2. The Permit Holder shall indemnify and save harmless the State of Iowa, its agencies and employees, from any and all causes of action, suits at law or in equity, for losses, damages, claims or demands, and from any and all liability and expense of whatsoever nature, arising out of or in connection with the Permit Holder's use or occupancy of the public highway.
- 3. The State of Iowa and the Department assume no responsibility for damages to the Permit Holder's property occasioned by any construction or maintenance operations on said highway if the facilities are not located in accordance with this permit.
- 4. The State of Iowa, its agencies or employees, will be liable for expense incurred by the Permit Holder in its use and occupancy of the highway right-of-way only when negligence of the State, its agencies or employees, is the sole proximate cause of such expense. Whether in contract, tort or otherwise, the liability of the State, its agencies and employees, is limited to the reasonable, direct expense to repair damaged utilities, and in no event will such liability extend to loss of profits or business, indirect, special, consequential or incidental damages.

D. Notification

- 1. The Permit Holder is responsible for contacting **lowa One-Call (1-800-292-8989)** and request the location of all underground utilities forty-eight (48) hours before excavation. Before beginning work in the highway right-of-way, the Permit Holder shall also contact any other known utility located in the area of the proposed work.
- 2. The Permit Holder agrees to give the Department forty-eight (48) hour notice of its intention to start construction or to perform routine maintenance on the highway right-of-way. Said notice shall be made to the local DOT contact person whose name is shown on Page 3.
- 3. **511 Notification**-In accordance with lowa Code section 321.348, cities and utilities **may not obstruct or close** primary highways or primary highway extensions (State highways within city limits) **without prior consent of the lowa DOT**, except in emergency situations. Before setting up a lane closure or a vertical/horizontal restriction of any kind on a primary highway, call your local lowa DOT Maintenance garage and call the Traffic Management Center per attached documents. Except in emergency situations, a 10 day advance notice is required.

http://www.iowadot.gov/traffic/utility/pdfs/511UtilityNotification.pdf

E. Buy America

Buy America applies to relocations of utility facilities that must move due to highway projects under certain specific conditions that include reimbursable locations and relocations due to interstate projects.

Please contact the Department's District Engineering Operation Technician (EOT) for more information on Buy America requirements or visit the following link: http://www.iowadot.gov/traffic/utility/utility.html

Permit Number:	

FOR DEPARTMENT USE ONLY

Special Requirements - in addition to the stipulations above, the following special requirements shall apply to this permit:

Applicant Signature and Agreement

The undersigned have read the stipulations of this permit agreement as stated, as well as attachments which may be included, and by signing this application agree to abide by all stipulations and to complete the work as proposed in compliance with the stipulations and attachments within one year from the date Department approval is granted for said request. Failure on the part of the applicant to abide by the stipulations or to construct the work desired as stipulated and within the time frame stated shall render this agreement and request null and void. The undersigned also agrees to save harmless the State of Iowa and the Iowa Department of Transportation from any damage or Iosses that may be sustained by any person or persons on account of the conditions and requirements of this agreement.

	Name of Agent (Print or Type)	Agent/Owner (Signature		Title Outside	Plant Eng	gineer
	Name of Owner (Print or Type) Jeff Klocko		7	Date 4	1/30/201	 19
	e-Mail Address jeff.klocko@aureon.com			·		
	CITY ACTION (IF PROPOSED WORK IS WITHII	N AN INCORPORATED (CITY, CITY ACT	ION IS REQUIRE	D)	
	"The undersigned city joins in the grants embo condition that all of the covenants and undertaking of the undersigned city and recommends action of	ngs therein running to the	Iowa Departmen	nt of Transportation	on shall ir	nure to the benefit
	Recommend Approval Do I	Not Recommend Approval			None Re	quired
	Handwritten Signature	Title		Date		
	Type or Print Name		Authorized Office	cial for the City of		
	e-Mail Address					
i	COUNTY ACTION (IF PROPOSED WORK CRO	SSES COUNTY RIGHT-	OF-WAY, COUN	TY ACTION IS RI	EQUIRE	D)
	"The undersigned county joins in the grants em condition that all of the covenants and undertaking of the undersigned county and recommends action Recommend Approval Do N	ngs therein running to the	Iowa Departmen	nt of Transportation	on shall ir	nure to the benefit official".
	Handwritten Signature	Title		Date		
	Type or Print Name	1	Authorized Office	cial for the County	of	
١	e-Mail Address					
i	FEDERAL HIGHWAY ADMINISTRATION ACTION	ON (WHEN REQUIRED)				
	_	Not Recommend Approval			None Re	equired
	Authorized FHWA Representative Signature				Date	
	DEPARTMENT OF TRANSPORTATION FINAL	ACTION				
		Dication Denied		Permit Number:		
	Authorized Highway District Representative	Signature	l		Date	
ļ	e-Mail Address					
	Notice of intention to commence activities on the hig actually commencing the activities as herein granted Transportation representative. Except in emergencial	d by this approved applicati	on. Notice is to be	e given to the follow	wing Iowa	
	Local DOT Contact Person (Type or Print Name)				Phone	e Number
	Street Address		City/Town		State IA	ZIP Code
	e-Mail Address					

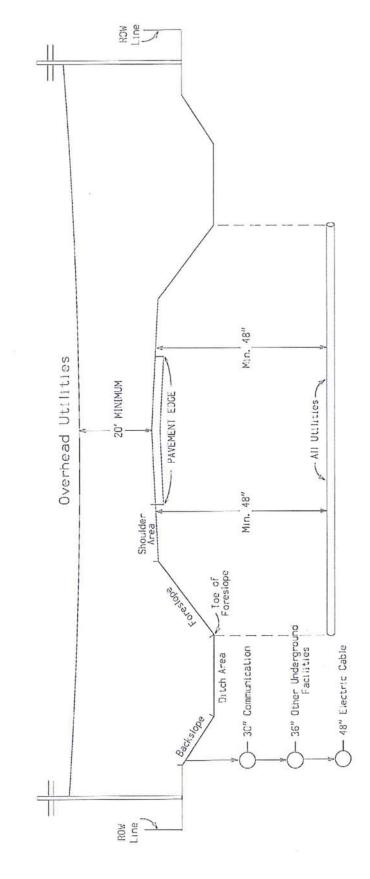


Site Plan & Attachments Checklist for IDOT Utilities Accommodation Permit

\checkmark	Plans showing IADOT Highway Centerline, Highway Number, DOT Stationing and Milepost are required.
\checkmark	Visible orientation (North Arrow) and identifying landmarks are required.
\checkmark	Clearly identify Right Of Way (ROW) line with horizontal distance from highway centerline shown, including all breakpoints and changes in the ROW distances.
\checkmark	Provide Iowa One Call design request information. (Minimally, the list of utilitities)
\checkmark	List all of the existing utilities in the installation area. Describe how your installation will address existing utilities that are in conflict, and show all observable existing features, such as power poles, pedestals, markers, handholes, trees, etc.
\checkmark	Show all Construction features/Bore Pits with the running line and horizontal distance from roadway edge or centerline. (showing Clear Zone compliance) http://www.iowadot.gov/traffic/pdfs/UtilityPolicy.pdf
\checkmark	Show the start/stop stationing and depths or elevations for all bores, longitudinal and transverse.
\checkmark	Show the start/stop stationing and depths or elevations for all plowing locations.
\checkmark	Show easing start/stop locations, lengths, diameter, and material if easings are used.
✓	Show all facilities that are to be installed on the site plan. This includes pedestals, wire, conduit, poles, guy anchors, junction boxes, handholes and manholes. ALL MUST BE REFERENCED BY DOT Stationing and distance from centerline.
\checkmark	Show where installation starts and stops, leaves ROW, stops at existing pedestal, pole, etc. Use IADOT stationing and distance from centerline of the start and stops.
\checkmark	Identify any physical focal points, posts, pedestals, shutoffs, overflow valves, hydrants, etc.
\checkmark	Describe any other work to accomplish installation before, during and/or after installation, including: removal of brush/trees, removal of underbuild, construction of access, fence removal, fence replacement, etc.
\checkmark	Identify unusual issues to be pointed out on the site plan. CLARITY IS THE KEY, we can't assume you will do it if it is not shown in the plan.
	<u>Attachments</u>
	Proper Traffic Control Standards (IADOT TCxxx Series Standard plans preferred) Available at - http://www.iowadot.gov/design/stdplne_tc.htm
	Required Height / Depth Typical (Supplied by the Department)
	Tile Repair Guide (Rural Locations) (Supplied by the Department)
	Special Seeding Requirements and Erosion Control (Supplied by the Department)
	511 Lane Restriction Requirements (If lane restriction is anticipated) (Supplied by the Department)
	If paper applications are submitted, at least 2 sets of site plans (11 x 17 preferred) and 1 original of the permit application with all original signatures (Scanned and emailed copies are accepted)

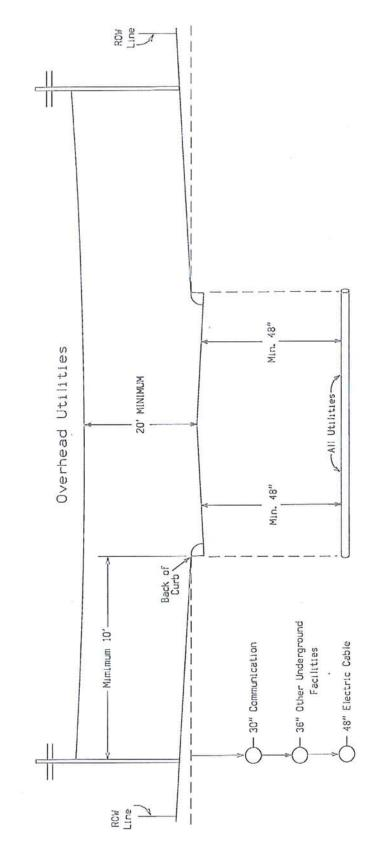
ALL ITEMS MUST BE LEGIBLE FOR REVIEW AND FOR RESCANNING PURPOSES

Minimum Policy Requirements Rural Section Non-Freeway Highway



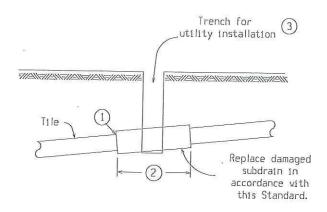
Utilities shall be locted between the toe of foreslope and the highway row line. Utilities should be located as near to the highway row line as practical. See Utility Policy, Section 115.13 for further details. Notes:

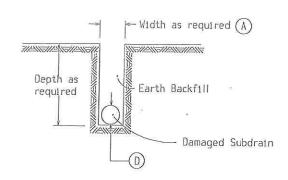
Minimum Policy Requirements Urban Section Non - Freeway Highway



Notes: Utilities shall be located between back of curb and the highway row. Utilities should be located as near to the highway row line as practical. See Utility Policy, Section 115.13 for further details.

Tile Line Repair Guideline





Note:

Replacement of drainage tile shall be accomplished so as to cause the minimum of disturbance to existing field tile. The repaired drainage tile shall be left in a functional condition with special emphasis placed on maintaining existing flow line elevations.

(A)= A minimum of 24" shall be excavated outside the normal utility trench wall or such greater width as may be required to expose a minimum of 12" of undamaged drain tile.

REPL	ACE	MENT	SCH	HEDU	LE -	- CA	SE '	Α'		
Existing Tile ①	4	6	8	10	12	15	18	21	24	>24
Proposed Subdrain Size										
Concrete Pipe	SET	5.	12	15	15	18	21	24	30	D+6"
Coated C.M.P.	10	12	15	18	21	24	30	36	36	*

* Replacement sizes provide equivalent capacity based on 6'' settlement assumming a 0.20% slope with n = 0.013 for concrete pipe and n = 0.025 for corrugated pipe (Manning Formula)

NOTES:

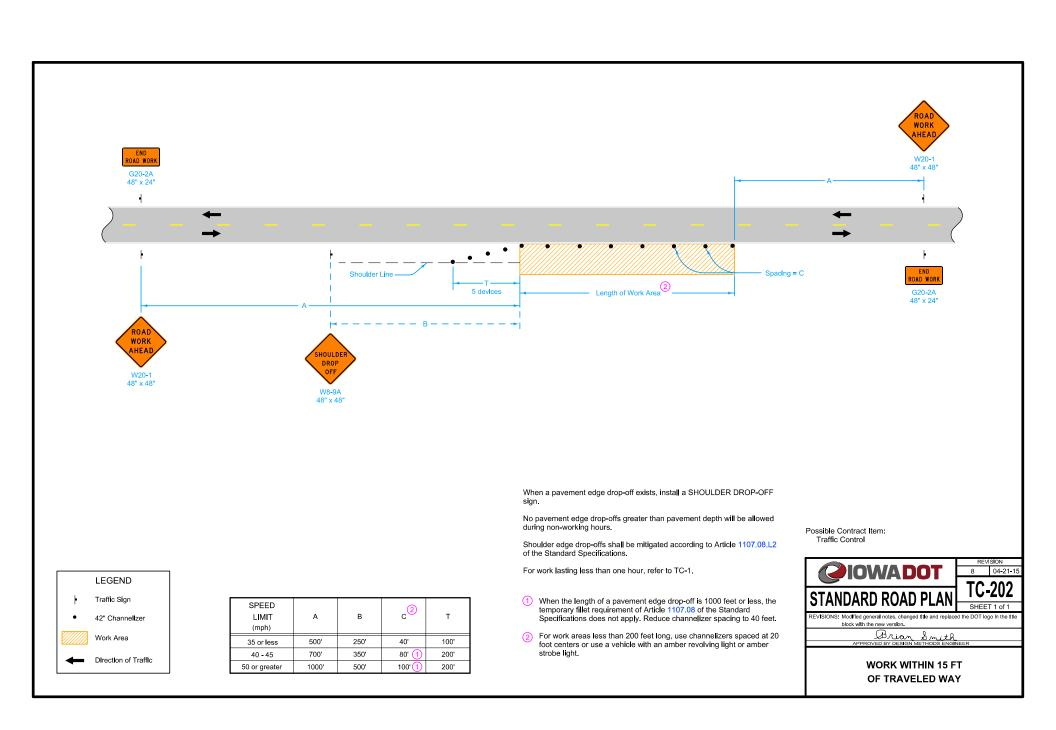
Tile lines disturbed within the right-of-way (outside the Roadway Embankment Area \star) limits shall be repaired as follows:

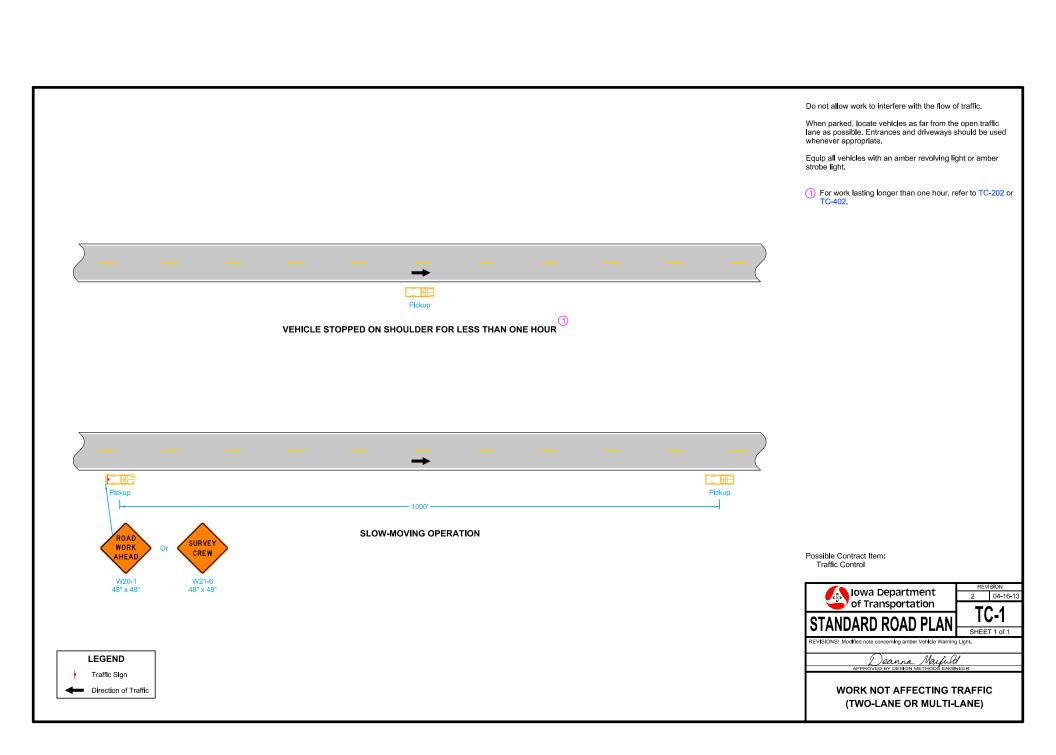
May be repaired with schedule 40 PVC pipe of compatible size or in accordance with the replacement schedule-case 'A' as listed above. Replacement with schedule 40 PVC pipe shall require using a connecting device of a Femco plain and plain flexible pipe coupling or equal.

Tile lines disturbed within the "Roadway Embankment Area" shall be replaced in accordance with the replacement schedule - case 'A' stated above and as follows:

()Concrete collar to be placed around joint where existing tile line and corrugated aluminized metal pipe connect.

- Minimum length of corrugated metal pipe shall be 4 feet. Minimum length of 2 feet on each side of the tile line break location.
- ③Trench shall be backfilled with 8 inches loose material, compacted to 6 inches with a minimum of 95% compaction of natural density.
 - A. Backfill and compact area around drain tile to be completed by hand until new tile is completely covered. Remainder of the trench shall be backfilled by acceptable methods.
 - B. Area shall require inspection by the Iowa Department of Transportation inspectors or their designated personnel prior to backfilling of trench.
- * "Roadway Embankment Area" is defined as the area lying between the foreslopes of a two-lane roadway and from near foreslope to far foreslope of a four lane roadway.





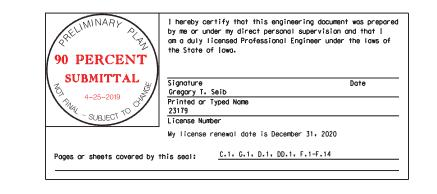
PROJECT COORDINATION CONTACTS					
NAME	AGENCY	PHONE NUMBER	EMAIL		
JEFF KLOCKO	AUREON	515-830-0445	JEFF.KLOCKO@AUREON.COM		
ANGELA SILVEY	HARDIN COUNTY	641-858-3182	ASILVEY@HARDINCOUNTYIA.GOV		
KEVIN SCHLESKY	IOWA DOT	515-663-6363	KEVIN.SCHLESKY@IOWADOT.US		

HARDIN COUNTY, IOWA AUREON COVER 2 - BUCKEYE

PERMITS REQUIRED				
SHT. NO.	DESCRIPTION			
F.1-F.14	HARDIN COUNTY			
F.9, F.11	HARDIN COUNTY DRAINAGE DISTRICT			
F.12	IOWA DOT UTILITY ACCOMMODATION (IA-20)			

SHT. NO.	SHEET INDEX
C.1	COVER SHEET
G.1	GENERAL NOTES & SUMMARY OF QUANTITIES
D.1	DETAILS
DD.1	DRAINAGE DISTRICT NOTES
F.1-F.14	FIBER DESIGN





Date: 4/25/2019

PROJECT: COVER 2 - BUCKEYE

olsson

///AUREON





PRIOR TO CONSTRUCTION:

CALL 811 FOR LOCATION OF UNDERGROUND TELEPHONE, ELECTRIC, GAS MAINS, CABLE TELEVISION AND OTHER UTILITIES.

EXISTING UNDERGROUND AND OVERHEAD UTILITIES AND DRAINAGE STRUCTURES HAVE BEEN PLOTTED FROM AVAILABLE INFORMATION AND THEREFORE, THEIR LOCATIONS MUST BE CONSIDERED APPROXIMATE ONLY. IT IS THE RESPONSIBILITY OF THE INDIVIDUAL CONTRACTORS TO EXACTLY LOCATE AND PROTECT EACH EXISTING UTILITY BEFORE AND DURING ACTUAL CONSTRUCTION. CONSTRUCTION SHALL MEET LOCAL PERMITTING JURISDICTIONS STANDARD CONSTRUCTION SPECIFICATIONS AND STANDARD PLANS.

COVER

LEGEND OF SYMBOLS

CABLE AND CONDUIT DESIGNATIONS

B is Conduit Bored (ie..3" B) C is conductor (ie., 3/C) CC is Coaxial Cable CCC is Camera Control Cable CDC is Camera Detector Cable CG is Circuit Ground CPC is Camera Power Cable DB is Direct Buried DMSC is Dynamic Message Sign Cable EDC is Emergency Detector Cable ETW is Electric Tracer Wire EX is Existing FI is Fabric Interduct FLC is Fiber Locate Cable FTW is Fiber Tracer Wire INS is Install INT is Intraduct

LC is Lead-In Cable
M is Conduit Mounted (ie..2" M)
MB is Main Line Conduit Group Bored (6) 1 1/4"
MM is Multi Mode Fiber Cable
MT is Main Line Conduit Group Trenched (6) 1 1/4"
NO is Number
OH is Over Head
PR is Pair of Communication (ie.. 6 PR)
REL is Relocate
REM is Remove
RGS is Rigid Galvanized Steel
SC is Service Cable
SL is Street Light
SM is Single Mode Fiber Cable
T is Conduit Trenched (ie..3" T)
TW is Tracer Wire (black or green)

PROJECT NOTES

1. THE LOCATIONS OF ALL AERIAL AND UNDERGROUND UTILITY
FACILITIES MAY NOT BE INDICATED ON THESE PLANS. UNDERGROUND
UTILITIES, WHETHER SHOWN OR NOT, WILL BE LOCATED AND FLAGGED
BY THE UTILITIES UPON THE REQUEST OF THE CONTRACTOR. NO
EXCAVATION WILL BE PERMITTED IN THE AREA OF THE UNDERGROUND
UTILITIES UNTIL ALL SUCH FACILITIES HAVE BEEN LOCATED AND
IDENTIFIED TO THE SATISFACTION OF ALL PARTIES. THE CONTRACTOR
SHALL BE RESPONSIBLE FOR PROTECTION OF ALL UNDERGROUND AND
AERIAL UTILITIES AND CONSTRUCTIONS.

2. REQUIREMENTS:

A. DEPTH-THE UTILITY INSPECTOR SHALL MONITOR THE MINIMUM DEPTH OF COVER:

COMMUNICATIONS......36" ELECTRIC....48' WATER OR SEWER.....60" GAS.......48' DRAINAGE TILE.......24"

- B. FORTY-TWO (42) INCHES BELOW A PROJECTED SLOPE FROM THE FLOW LINE OF A DITCH AT A THREE (3) HORIZONTAL AND ONE (1) VERTICAL SLOPE,
- C. FORTY-EIGHT (48) INCHES UNDER A ROADWAY MEASURED FROM THE SURFACE OF SAID ROADWAY TO THE TOP OF THE INSTALLATION,
- D. FORTY-EIGHT (48) INCHES UNDER A STORM WATER OR CREEK CHANNEL DESIGN FLOW LINE, AND
- E. MAINTAIN A MINIMUM OF 24" OF VERTICAL & HORIZONTAL SPACING FROM EXISTING UTILITIES.
- F. THE APPLICANT SHALL USE REFERENCE MARKERS WITHIN THE RIGHT-OF-WAY TO LOCATE LINE AND CHANGES IN ALIGNMENT, AS WELL AS TILE LINE LOCATIONS. A PERMANENT WARNING TAPE SHALL BE PLACED ONE (1) FOOT ABOVE ALL UNDERGROUND UTILITY LINES.
- G. RESIDENTS ALONG THE UTILITY ROUTE SHALL HAVE UNINTERRUPTED ACCESS TO THE PUBLIC ROADS.
- H. THE APPLICANT AND ROAD DEPARTMENT REPRESENTATIVE SHALL MAKE A JOINT ASSESSMENT OF THE ROAD SURFACING BEFORE AND AFTER CONSTRUCTION. THE APPLICANT SHALL APPLY GRANULAR SURFACING TO RESTORE THE ROAD TO ORIGINAL CONDITION. ANY DISTURBED AREAS WITHIN THE RIGHT-OF-WAY SHALL BE RESTORED TO ORIGINAL CONDITION. RE-CONSTRUCTION WORK THAT IS PERFORMED BY THE COUNTY WILL BE ASSESSED TO THE APPLICANT.
- I. UTILITY LINES HAVING AN INSIDE DIAMETER OF MORE THAN 2" WHICH CROSS BENEATH A PAVED ROADWAY SHALL BE PLACED WITHIN APPROVED CASINGS. CABLE CASINGS MAY BE PLACED THROUGH THE SUB-GRADE BY DIRECTIONAL BORING OR OTHER APPROVED METHODS. THE CASINGS SHALL EXTEND TO THE TOE OF THE FORE SLOPE ON EACH SIDE OF THE ROADWAY.
- J. PLOWING MAY BE ALLOWED ON UNPAVED ROADS. WHERE AN OPEN TRENCH IS REQUESTED OR REQUIRED, BACKFILLING SHALL BE COMPACTED IN LAYERS OF 6" OR LESS TO AVOID SETTLEMENT. PLOWING WILL BE ALLOWED FROM SHOULDER-LINE TO SHOULDER-LINE ONLY. ALL LINES PLACED BETWEEN SHOULDER-LINE AND RIGHT-OF-WAY LINE SHALL BE TRENCHED.
- K. ANY EXCAVATION, TRENCHING, OR PLOWING WITHIN THE RIGHT-OF-WAY FROM NOVEMBER 15-MARCH 15 MAY CAUSE EXCESSIVE DISTURBANCE TO THE ROADWAY AND THEREFORE WILL BE REVIEWED ON A CASE-BY-CASE BASIS. DEPENDING UPON THE WEATHER, APPROVAL MAY BE SLISPENDED.
- L. OVERHEAD UTILITIES SHALL BE LOCATED TWO (2) FEET INSIDE THE R.O.W. LINE. VERTICAL CLEARANCE OVER ROADWAYS SHALL BE A MINIMUM OF EIGHTEEN (18) FEET MEASURED AT THE CENTERLINE OF THE ROADWAY, ANY OVERHANG PROBLEMS WITH CROSS-ARMS MUST BE ADDRESSED BY THE UTILITY.
- M. CONSTRUCTION SIGNING SHALL COMPLY WITH THE MANUAL OF UNIFORM TRAFFIC CONTROL DEVICES. ALL WORK SHALL CONFROM TO THE IOWA DEPARTMENT OF TRANSPORTATION CONSTRUCTION MANUAL, STATEWIDE URBAN DESIGN STANDARDS (SUDAS), AASHTO ROADSIDE DESIGN GUIDE, AND CRITERIA SET FORTH THEREIN.
- N. ALL EQUIPMENT SHALL BE ROMOVED FROM THE RIGHT-OF-WAY BETWEEN THE HOURS OF 30 MINUTES BEFORE SUNSET TO 30 MINUTES AFTER SUNRISE.
- 3. ALL POTHOLES IN SIDEWALK PANELS WILL REQUIRE FULL PANEL REPLACEMENT.
- 4. ANY CUT OR POTHOLE IN A CONCRETE STREETS PANEL WILL REQUIRE FULL PANEL REPLACEMENT.
- 5. ANY CUT OR POTHOLE IN A ASPHALT STREET LANE WILL REQUIRE SEAM TO SEAM ASPHALT MILLING AND REPLACEMENT.

SUMMARY OF QUANTITIES					
ITEM	UNIT	QUANTITY			
CONDUIT, 1.25" P	LF.	15,329			
CONDUIT, 1.25" B	LF.	2,041			
PULL BOX, 24"X36"X36"	EA.	2			
FIBER, ARMORED	LF.	17,370			
FIBER, ARMORED, UNDERGROUND SLACK STORAGE	LF.	500			

GENERAL NOTES & SUMMARY OF QUANTITIES

 PROJECT NO.
 SHEET NO.

 018-1341
 G.1

 Date: 4/25/2019
 Drawn: RAM Checked: RAM Annoyed: GTS

PROJECT: COVER 2 - BUCKEYE

olsson

///AUREON



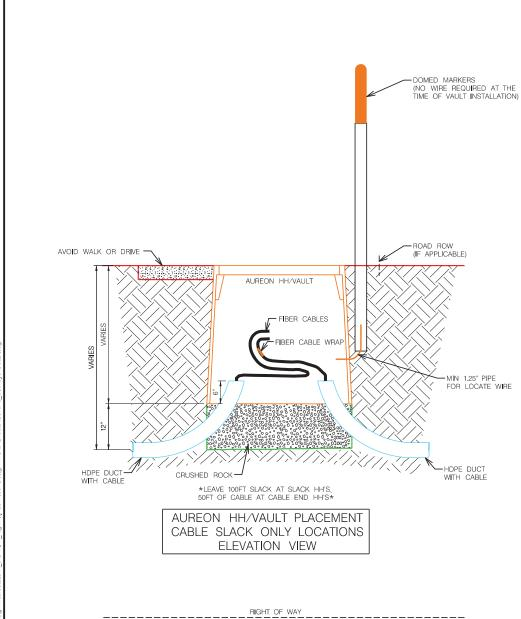
PRIOR TO CONSTRUCTION:

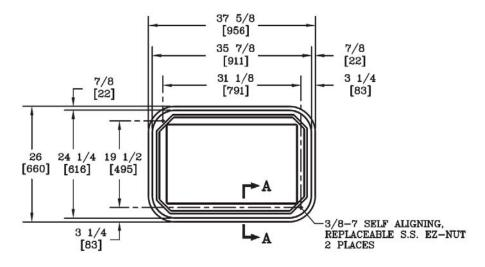
CALL 811 FOR LOCATION OF UNDERGROUND TELEPHONE, ELECTRIC, GAS MAINS, CABLE TELEVISION AND OTHER UTILITIES

EXISTING UNDERGROUND AND OVERHEAD UTILITIES AND DRAINAGE STRUCTURES HAVE BEEN PLOTTED FROM AVAILABLE INFORMATION AND THEREFORE, THEIR LOCATIONS MUST BE CONSIDERED APPROXIMATE ONLY. IT IS THE RESPONSIBILITY OF THE INDIVIDUAL CONTRACTORS TO EXACTLY LOCATE AND PROTECT EACH EXISTING UTILITY BEFORE AND DURING ACTUAL CONSTRUCTION. CONSTRUCTION SHALL MEET LOCAL PERMITTING

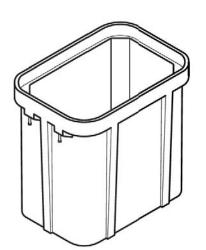
LOCAL PERMITTING
JURISDICTIONS STANDARD
CONSTRUCTION SPECIFICATIONS
AND STANDARD PLANS.







AUREON QUAZITE 24X36X36 DETAIL



PROJECT NO. SHEET NO.

018–1341 D.1

Date: 4/25/2019 Drawn: RAM Checked: RAM Approved: GTS

PROJECT: COVER 2 - BUCKEYE

olsson

///AUREON



PRIOR TO CONSTRUCTION:

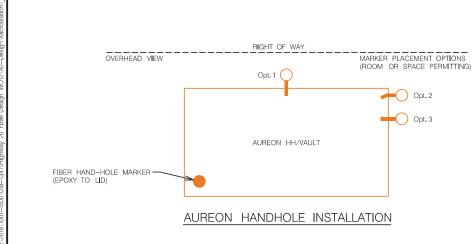
CALL 811 FOR LOCATION OF UNDERGROUND TELEPHONE, ELECTRIC, GAS MAINS, CABLE TELEVISION AND OTHER UTILITIES.

EXISTING UNDERGROUND AND OVERHEAD UTILITIES AND DRAINAGE STRUCTURES HAVE BEEN PLOTTED FROM AVAILABLE INFORMATION AND THEREFORE, THEIR LOCATIONS MUST BE CONSIDERED APPROXIMATE ONLY. IT IS THE RESPONSIBILITY OF THE INDIVIDUAL CONTRACTORS TO EXACTLY LOCATE AND PROTECT EACH EXISTING UTILITY BEFORE AND DURING ACTUAL CONSTRUCTION.

LOCAL PERMITTING
JURISDICTIONS STANDARD
CONSTRUCTION SPECIFICATIONS
AND STANDARD PLANS.



DETAILS



Date: 4/25/2019

PROJECT: COVER 2 - BUCKEYE

olsson

///AUREON







PRIOR TO CONSTRUCTION:

UNDERGROUND TELEPHONE, ELECTRIC, GAS MAINS, CABLE TELEVISION AND OTHER UTILITIES.

EXISTING UNDERGROUND AND OVERHEAD UTILITIES AND DRAINAGE STRUCTURES HAVE BEEN PLOTTED FROM AVAILABLE INFORMATION AND THEREFORE, THEIR LOCATIONS MUST BE CONSIDERED APPROXIMATE ONLY. IT IS THE RESPONSIBILITY OF THE INDIVIDUAL CONTRACTORS TO EXACTLY LOCATE AND PROTECT EACH EXISTING UTILITY BEFORE AND DURING ACTUAL CONSTRUCTION. CONSTRUCTION SHALL MEET

LOCAL PERMITTING JURISDICTIONS STANDARD CONSTRUCTION SPECIFICATIONS AND STANDARD PLANS.



FIBER DESIGN

SHEET

MATCH



Permit No:					
	d		anent Installation porary Installation		
agrees to comply with the County Engineer a	Application for telecommunication the following permit requirement as deemed necessary to promote only unless waived in writing by the	ts. Compl e public he	ance shall be deter ealth, safety, and ge	rmined b eneral w	by the sole discretion of elfare. These
APPLICANT NAME:	Ryan Meints (Olsson) o	n behal	f of Jeff Klocko	(Aure	eon)
STREET ADDRESS:	7760 Office Plaza Drive	South			
_{CITY:} West Des M		STATE:	IA	ZIP:	50266
PHONE: 515-830-	-0445 _{FAX:}	co	NTACT PERSON:	Jeff K	(locko
TYPE OF WORK: [Directional bore of condu	it/fiber a	and direct bury	of fibe	er per plans

1 LOCATION PLAN

An applicant shall file a completed location plan as an attachment to this Utility Permit Application. The location plan shall set forth the location of the proposed line on the secondary road system and include a description of the proposed installation.

2. WRITTEN NOTICE

At least five (5) working days prior to the proposed installation, an applicant shall file with the County Engineer a written notice stating the time, date, location, and nature of the proposed installation.

3 INSPECTION

The County Engineer may provide a full-time inspector during the installation of all lines to ensure compliance with this Utility Permit. The inspector shall have the right, during reasonable hours and after showing proper identification, to enter any installation site in the discharge of the inspector's official duties, and to make any inspection or test that is reasonably necessary to protect the public health, safety, and welfare.

4. INSPECTION FEES

The applicant shall pay actual costs directly attributable to the installation inspection conducted by the County Engineer. Within thirty (30) days after completion of the installation, the County Engineer shall submit a statement for inspection services rendered. The applicant agrees to reimburse the county within thirty (30) days of billing.

5. REQUIREMENTS

The installation inspector shall assure that the following requirements have been met:

- A. Construction signing shall comply with the Manual on Uniform Traffic Control Devices
- B. Depth (Add additional depth if ditch has silted to the thickness of the deposited silt.) The minimum depth of cover shall be as follows:

- C. Minimum roadway overhead clearance for utility lines shall be 20 feet.
- D. The applicant shall use reference markers in the right-of-way (ROW) boundary to locate line and changes in alignment as required by the County Engineer. A permanent warning tape shall be placed one (1) foot above all underground utility lines.
- E. All tile line locations shall be marked with references located in the ROW line.
- F. No underground utility lines shall cross over a crossroad drainage structure without approval from the County Engineer.
- G. Residents along the utility route shall have uninterrupted access to the public roads. An all weather access shall be maintained for residents adjacent to the project.
- H. After construction, granular surfacing shall be added to the road by the applicant to restore the road to its original condition. After surfacing has been applied, the road surface shall be reviewed by the County Engineer once the road has been saturated, to determine if additional surfacing on the roadway by the applicant is necessary.
- All damaged areas within the ROW shall be repaired and restored to at least their former condition by the
 applicant or the cost of any repair work caused to be performed by the county will be assessed against
 the applicant.
- J. Areas disturbed during construction which present an erosion problem shall be solved by the applicant in a manner approved by the County Engineer.
- K. All trenches, excavations, and utilities that are knifed shall be properly tamped.
- L. All utilities shall be located between the bottom of the backslope and the bottom of the foreslope, unless otherwise approved in writing by the County Engineer prior to installation.
- M. Road crossing shall be bored. The depth below the road surface shall match the minimum depth of cover for the respective utility.

6. NON-CONFORMING WORK

The County Engineer may halt the installation at any time if the applicant's work does not meet the requirements set forth in this Utility Permit Application.

7. COUNTY INFRACTION

Violation of this permit is a county infraction under Iowa Code Section 331.307, punishable by a civil penalty of \$100 for each violation. Each day that a violation occurs or is permitted to exist by the applicant constitutes a separate offense.

8. HOLD HARMLESS

The utility company shall save this county harmless of any damages resulting from the applicant's operations. A copy of a certificate of insurance naming this county as an additional insured for the permit work shall be filed in the County Engineer's Office prior to installation. The minimum limits of liability under the insurance policy shall be \$1,000,000.

9. PERMIT REQUIRED

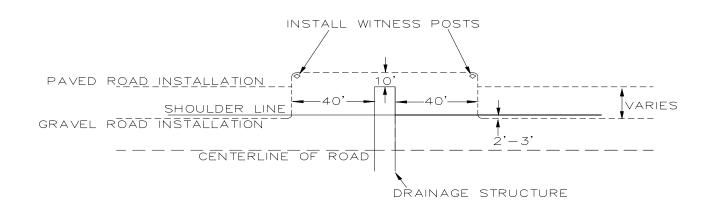
No applicant shall install any lines unless such applicant has obtained a Utility Permit from the County Engineer and has agreed in writing that said installation will comply with all ordinances and requirements of the county for such work. Applicants agree to hold the county free from liability for all damage to applicant's property which occurs proximately as a result of the applicant's failure to comply with said ordinances or requirements.

10. RELOCATION

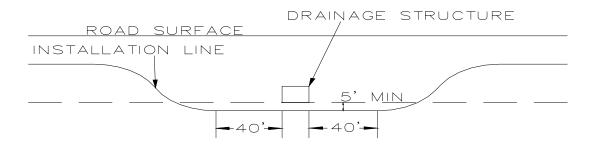
The applicant shall, at any time subsequent to installation of utility lines, at the applicant's own expense, relocate or remove such lines as may become necessary to conform to new grades, alignment or widening of ROW resulting from maintenance or construction operations for highway improvements.

DATE: 4/29/2019 COMP	_{ANY:} Aureon
SIGNATURE:	
RECOMMENDED FOR APPROVAL:	
DATE:	
-	COUNTY ENGINEER
APPROVAL:	
DATE:	
	CHAIRMAN, BOARD OF SUPERVISORS

NON-BORED INSTALLATION DETAIL



BORED INSTALLATION DETAIL




PROJECT COORDINATION CONTACTS					
NAME	AGENCY	PHONE NUMBER	EMAIL		
JEFF KLOCKO	AUREON	515-830-0445	JEFF.KLOCKO@AUREON.COM		
ANGELA SILVEY	HARDIN COUNTY	641-858-3182	ASILVEY@HARDINCOUNTYIA.GOV		
KEVIN SCHLESKY	IOWA DOT	515-663-6363	KEVIN.SCHLESKY@IOWADOT.US		

HARDIN COUNTY, IOWA AUREON COVER 2 - BUCKEYE

	PERMITS REQUIRED
SHT. NO.	DESCRIPTION
F.1-F.14	HARDIN COUNTY
F.9, F.11	HARDIN COUNTY DRAINAGE DISTRICT
F.12	IOWA DOT UTILITY ACCOMMODATION (IA-20)

SHT. NO.	SHEET INDEX
C.1	COVER SHEET
G.1	GENERAL NOTES & SUMMARY OF QUANTITIES
D.1	DETAILS
DD.1	DRAINAGE DISTRICT NOTES
F.1-F.14	FIBER DESIGN





Date: 4/25/2019

PROJECT: COVER 2 - BUCKEYE

olsson

///AUREON





PRIOR TO CONSTRUCTION:

CALL 811 FOR LOCATION OF UNDERGROUND TELEPHONE, ELECTRIC, GAS MAINS, CABLE TELEVISION AND OTHER UTILITIES.

EXISTING UNDERGROUND AND OVERHEAD UTILITIES AND DRAINAGE STRUCTURES HAVE BEEN PLOTTED FROM AVAILABLE INFORMATION AND THEREFORE, THEIR LOCATIONS MUST BE CONSIDERED APPROXIMATE ONLY. IT IS THE RESPONSIBILITY OF THE INDIVIDUAL CONTRACTORS TO EXACTLY LOCATE AND PROTECT EACH EXISTING UTILITY BEFORE AND DURING ACTUAL CONSTRUCTION. CONSTRUCTION SHALL MEET LOCAL PERMITTING JURISDICTIONS STANDARD CONSTRUCTION SPECIFICATIONS AND STANDARD PLANS.

COVER

LEGEND OF SYMBOLS

CABLE AND CONDUIT DESIGNATIONS

B is Conduit Bored (ie..3" B) C is conductor (ie., 3/C) CC is Coaxial Cable CCC is Camera Control Cable CDC is Camera Detector Cable CG is Circuit Ground CPC is Camera Power Cable DB is Direct Buried DMSC is Dynamic Message Sign Cable EDC is Emergency Detector Cable ETW is Electric Tracer Wire EX is Existing FI is Fabric Interduct FLC is Fiber Locate Cable FTW is Fiber Tracer Wire INS is Install INT is Intraduct

LC is Lead-In Cable
M is Conduit Mounted (ie..2" M)
MB is Main Line Conduit Group Bored (6) 1 1/4"
MM is Multi Mode Fiber Cable
MT is Main Line Conduit Group Trenched (6) 1 1/4"
NO is Number
OH is Over Head
PR is Pair of Communication (ie.. 6 PR)
REL is Relocate
REM is Remove
RGS is Rigid Galvanized Steel
SC is Service Cable
SL is Street Light
SM is Single Mode Fiber Cable
T is Conduit Trenched (ie..3" T)
TW is Tracer Wire (black or green)

PROJECT NOTES

1. THE LOCATIONS OF ALL AERIAL AND UNDERGROUND UTILITY
FACILITIES MAY NOT BE INDICATED ON THESE PLANS. UNDERGROUND
UTILITIES, WHETHER SHOWN OR NOT, WILL BE LOCATED AND FLAGGED
BY THE UTILITIES UPON THE REQUEST OF THE CONTRACTOR. NO
EXCAVATION WILL BE PERMITTED IN THE AREA OF THE UNDERGROUND
UTILITIES UNTIL ALL SUCH FACILITIES HAVE BEEN LOCATED AND
IDENTIFIED TO THE SATISFACTION OF ALL PARTIES. THE CONTRACTOR
SHALL BE RESPONSIBLE FOR PROTECTION OF ALL UNDERGROUND AND
AERIAL UTILITIES AND CONSTRUCTIONS.

2. REQUIREMENTS:

A. DEPTH-THE UTILITY INSPECTOR SHALL MONITOR THE MINIMUM DEPTH OF COVER:

COMMUNICATIONS......36" ELECTRIC....48' WATER OR SEWER.....60" GAS.......48' DRAINAGE TILE.......24"

- B. FORTY-TWO (42) INCHES BELOW A PROJECTED SLOPE FROM THE FLOW LINE OF A DITCH AT A THREE (3) HORIZONTAL AND ONE (1) VERTICAL SLOPE,
- C. FORTY-EIGHT (48) INCHES UNDER A ROADWAY MEASURED FROM THE SURFACE OF SAID ROADWAY TO THE TOP OF THE INSTALLATION,
- D. FORTY-EIGHT (48) INCHES UNDER A STORM WATER OR CREEK CHANNEL DESIGN FLOW LINE, AND
- E. MAINTAIN A MINIMUM OF 24" OF VERTICAL & HORIZONTAL SPACING FROM EXISTING UTILITIES.
- F. THE APPLICANT SHALL USE REFERENCE MARKERS WITHIN THE RIGHT-OF-WAY TO LOCATE LINE AND CHANGES IN ALIGNMENT, AS WELL AS TILE LINE LOCATIONS. A PERMANENT WARNING TAPE SHALL BE PLACED ONE (1) FOOT ABOVE ALL UNDERGROUND UTILITY LINES.
- G. RESIDENTS ALONG THE UTILITY ROUTE SHALL HAVE UNINTERRUPTED ACCESS TO THE PUBLIC ROADS.
- H. THE APPLICANT AND ROAD DEPARTMENT REPRESENTATIVE SHALL MAKE A JOINT ASSESSMENT OF THE ROAD SURFACING BEFORE AND AFTER CONSTRUCTION. THE APPLICANT SHALL APPLY GRANULAR SURFACING TO RESTORE THE ROAD TO ORIGINAL CONDITION. ANY DISTURBED AREAS WITHIN THE RIGHT-OF-WAY SHALL BE RESTORED TO ORIGINAL CONDITION. RE-CONSTRUCTION WORK THAT IS PERFORMED BY THE COUNTY WILL BE ASSESSED TO THE APPLICANT.
- I. UTILITY LINES HAVING AN INSIDE DIAMETER OF MORE THAN 2" WHICH CROSS BENEATH A PAVED ROADWAY SHALL BE PLACED WITHIN APPROVED CASINGS. CABLE CASINGS MAY BE PLACED THROUGH THE SUB-GRADE BY DIRECTIONAL BORING OR OTHER APPROVED METHODS. THE CASINGS SHALL EXTEND TO THE TOE OF THE FORE SLOPE ON EACH SIDE OF THE ROADWAY.
- J. PLOWING MAY BE ALLOWED ON UNPAVED ROADS. WHERE AN OPEN TRENCH IS REQUESTED OR REQUIRED, BACKFILLING SHALL BE COMPACTED IN LAYERS OF 6" OR LESS TO AVOID SETTLEMENT. PLOWING WILL BE ALLOWED FROM SHOULDER-LINE TO SHOULDER-LINE ONLY. ALL LINES PLACED BETWEEN SHOULDER-LINE AND RIGHT-OF-WAY LINE SHALL BE TRENCHED.
- K. ANY EXCAVATION, TRENCHING, OR PLOWING WITHIN THE RIGHT-OF-WAY FROM NOVEMBER 15-MARCH 15 MAY CAUSE EXCESSIVE DISTURBANCE TO THE ROADWAY AND THEREFORE WILL BE REVIEWED ON A CASE-BY-CASE BASIS. DEPENDING UPON THE WEATHER, APPROVAL MAY BE SLISPENDED.
- L. OVERHEAD UTILITIES SHALL BE LOCATED TWO (2) FEET INSIDE THE R.O.W. LINE. VERTICAL CLEARANCE OVER ROADWAYS SHALL BE A MINIMUM OF EIGHTEEN (18) FEET MEASURED AT THE CENTERLINE OF THE ROADWAY, ANY OVERHANG PROBLEMS WITH CROSS-ARMS MUST BE ADDRESSED BY THE UTILITY.
- M. CONSTRUCTION SIGNING SHALL COMPLY WITH THE MANUAL OF UNIFORM TRAFFIC CONTROL DEVICES. ALL WORK SHALL CONFROM TO THE IOWA DEPARTMENT OF TRANSPORTATION CONSTRUCTION MANUAL, STATEWIDE URBAN DESIGN STANDARDS (SUDAS), AASHTO ROADSIDE DESIGN GUIDE, AND CRITERIA SET FORTH THEREIN.
- N. ALL EQUIPMENT SHALL BE ROMOVED FROM THE RIGHT-OF-WAY BETWEEN THE HOURS OF 30 MINUTES BEFORE SUNSET TO 30 MINUTES AFTER SUNRISE.
- 3. ALL POTHOLES IN SIDEWALK PANELS WILL REQUIRE FULL PANEL REPLACEMENT.
- 4. ANY CUT OR POTHOLE IN A CONCRETE STREETS PANEL WILL REQUIRE FULL PANEL REPLACEMENT.
- 5. ANY CUT OR POTHOLE IN A ASPHALT STREET LANE WILL REQUIRE SEAM TO SEAM ASPHALT MILLING AND REPLACEMENT.

SUMMARY OF QUANTI	TIES	
ITEM	UNIT	QUANTITY
CONDUIT, 1.25" P	LF.	15,329
CONDUIT, 1.25" B	LF.	2,041
PULL BOX, 24"X36"X36"	EA.	2
FIBER, ARMORED	LF.	17,370
FIBER, ARMORED, UNDERGROUND SLACK STORAGE	LF.	500

GENERAL NOTES & SUMMARY OF QUANTITIES

 PROJECT NO.
 SHEET NO.

 018-1341
 G.1

 Date: 4/25/2019
 Drawn: RAM Checked: RAM Annoyed: GTS

PROJECT: COVER 2 - BUCKEYE

olsson

///AUREON




PRIOR TO CONSTRUCTION:


CALL 811 FOR LOCATION OF UNDERGROUND TELEPHONE, ELECTRIC, GAS MAINS, CABLE TELEVISION AND OTHER UTILITIES

EXISTING UNDERGROUND AND OVERHEAD UTILITIES AND DRAINAGE STRUCTURES HAVE BEEN PLOTTED FROM AVAILABLE INFORMATION AND THEREFORE, THEIR LOCATIONS MUST BE CONSIDERED APPROXIMATE ONLY. IT IS THE RESPONSIBILITY OF THE INDIVIDUAL CONTRACTORS TO EXACTLY LOCATE AND PROTECT EACH EXISTING UTILITY BEFORE AND DURING ACTUAL CONSTRUCTION. CONSTRUCTION SHALL MEET LOCAL PERMITTING


LOCAL PERMITTING
JURISDICTIONS STANDARD
CONSTRUCTION SPECIFICATIONS
AND STANDARD PLANS.







AUREON QUAZITE 24X36X36 DETAIL



PROJECT NO. SHEET NO.

018–1341 D.1

Date: 4/25/2019 Drawn: RAM Checked: RAM Approved: GTS

PROJECT: COVER 2 - BUCKEYE

olsson

///AUREON



PRIOR TO CONSTRUCTION:


CALL 811 FOR LOCATION OF UNDERGROUND TELEPHONE, ELECTRIC, GAS MAINS, CABLE TELEVISION AND OTHER UTILITIES.

EXISTING UNDERGROUND AND OVERHEAD UTILITIES AND DRAINAGE STRUCTURES HAVE BEEN PLOTTED FROM AVAILABLE INFORMATION AND THEREFORE, THEIR LOCATIONS MUST BE CONSIDERED APPROXIMATE ONLY. IT IS THE RESPONSIBILITY OF THE INDIVIDUAL CONTRACTORS TO EXACTLY LOCATE AND PROTECT EACH EXISTING UTILITY BEFORE AND DURING ACTUAL CONSTRUCTION.

LOCAL PERMITTING
JURISDICTIONS STANDARD
CONSTRUCTION SPECIFICATIONS
AND STANDARD PLANS.



DETAILS



- THE DRAINAGE TILES SHOWN WITHIN THESE PLANS ARE ONLY AN APPROX. LOCATION AND SHOULD BE FIELD LOCATED WITH THE HELP OF THE HARDIN COUNTY DRAINAGE DISTRICT REPRESENTATIVE.
- 2. REFER TO HARDIN COUNTY DRAINAGE DISTRICT OFFICE FOR ANY RELATED QUESTIONS.

PROJECT NO.	SHEET	NO.
018-1341	DD).1
	Drawn: Checked:	RAM RAM
	Annroyed	GTS

PROJECT: COVER 2 - BUCKEYE

olsson

///AUREON







ELDORA, IA 50627

REQUIREMENTS FOR CONSTRUCTION ON, OVER, ACROSS OR BENEATH ESTABLISHED DRAINAGE DISTRICT

Upon issuance of a permit for utilities on, over, across or beneath established Hardin County Drainage Districts, the applicant shall be governed by these requirements and shall comply with all conditions contained herein.

- The Applicant shall furnish the Drainage District, or its representative, plats showing the exact location of the
 proposed construction. If it is found that such locations are in conflict with the present or proposed facilities and
 that a more desirable location is possible, the Applicant shall review such possible alignment changes. No
 construction is to commence with the drainage facility without an approved application.
- 2. Applicant shall comply with Iowa One-Call requirements prior to commencing any work.
- The Drainage District shall provide Applicant access to maps or other information regarding the location of all known drainage district facilities so that reasonable care may be taken by Applicant to avoid un-necessary damage to said drainage district facilities.
- 4. The Applicant shall hold the Drainage District harmless from any damage that may result to the Drainage District facility because of the construction or maintenance of the utility, and shall reimburse the Drainage District for any expenditures that the Drainage District may have to make on said Drainage District facilities resulting from Applicant's construction and installation of utilities, or their subsequent repair or modification.
- 5. The Applicant shall take all reasonable precaution during the construction of said utility to protect and safeguard the lives and property of the public and adjacent property owners and shall hold the Drainage District harmless from any damages or losses that may be sustained by adjacent property owners on account of such construction operations. Further, Applicant agrees to replace, repair or reimburse all damages to private property occasioned by Applicant's installation of subsequent modification or repairs.
- The Drainage District assumes no responsibility for damages to the Applicants property occasioned by any construction or maintenance operation of said Drainage District facilities, subsequent to Applicants installation
- A copy of a certificate of insurance naming the County/Drainage District as additional insured for their permit work shall be provided to the County Auditor prior to installation. The limit of liability under the insurance policy shall not be less than \$1.000.000 per occurrence.
- The Applicant agrees to give the Drainage District twenty-four (24) hours (Saturday and Sunday excluded) notice
 of its intention to commence construction on any lands within the jurisdiction of the Drainage District. Said notice
 shall be made in writing to the County Auditor or to the designated Drainage District representative.
- The Applicant agrees to place permanent, visible markers or monuments at locations where utility crosses
 Drainage District facilities. These monuments or markers shall identify the owners name, address and phone
 number.
- 10. The Drainage District Trustees may appoint a representative to inspect and approve all construction across Drainage District facilities as part of this permit. All compensation, wages, mileage and other expenses for this representative will be paid by the Applicant. It will be the responsibility of the Applicant to make all contacts with private parties (adjacent owners/operators) to determine the location of private drainage facilities. Said representative will also inspect all crossing of Drainage District facilities and may, if required, observe the crossing of private drainage facilities, and shall have the authority to require the Applicant to excavate and expose the crossing of any Drainage District facility where the representative believes it prudent to visually examine Applicants crossing of the Drainage District facility. Further, said representative has the authority to suspend construction and installation by the Applicant within any Drainage District jurisdicton by verbal order to the contractor at the site and a telephone call to Applicants contact person listed on page 1 within six (6) hours of the verbal order.

- 11. The construction and maintenance of Applicants installation shall be carried on in such a manner as to not interfere with or interrupt the function of said Drainage District facilities without the express written consent of the Drainage District Representative. In the event it becomes necessary to temporarily stop the flow of water, the following shall be completed by the Applicant:
 - a. If the crossing involves a tile line, the replacement of tile with approved materials, in the manner approved by the Drainage Districts designated representative, shall be performed as rapidly as possible. If the approved method of repair is impossible and the volume of water flowing in the tile is sufficient to create the possibility of crop loss or property damage, the Contractor will be permitted to temporarily blocks the tile line to prevent the flow of this tile water into the pipeline, or tile line dich. In the event this tile line is so temporarily blocked, the Contractor will be expected to provide sufficient pumping equipment to pump the impounded tile water across the construction ditch to the undisturbed tile line. Such temporary blockages of said Drainage District tile lines will be removed a rapidly as possible and any tile repairs caused by this blockage will be immediately repaired at the Applicants expense.
 - b. If the crossing involves an open ditch that is carrying sufficient flow of water to make it necessary to place a temporary dam across said open ditch, such temporary dams may be constructed only upon approval from the Drainage District designated prepresentative. The maximum elevation of this impounded water shall be determined by the designated Drainage District representative and all excess water must be allowed to flow across the construction ditch through either a closed metal culvert pipe or by pumping. All temporary dam structures are to be removed as soon as the crossing is completed. The construction and removal of these dams shall be in such a manner that the smooth and efficient function of the drainage ditch is not impaired, with all costs and damages borne by Applicant.
- 12. The Applicant will at any time subsequent to the commencement of construction, and at Applicants sole expense, reconstruct or replace its installation as may be necessary to conform to new grade or alignments resulting from maintenance or construction operations by the Drainage District in connection with any of its drainage facilities. Applicant agrees to do this within forty-five (45) days of receipt of written request from the Drainage District, or such longer time period as the Drainage District may specify, without cost to the Drainage District. Such reconstruction or realignment of Applicants improvements shall be made in accordance with and approved by the Drainage District or its designated representative. If the Applicant is unable to comply within the time period specified above, the Drainage District may cause the work to be done and the Applicant will pay the cost thereof upon receipt of a statement of such costs.
- 13. CROSSING OF OPEN DITCH FACILITIES. Utility crossings shall be constructed as follows, as directed by the designated representative of the Drainage District:
 - Passage of installation in a horizontal plane five feet (5') below design grade of drainage ditch, as established by the Drainage District representative.
 - b. The above depth to extend to a point two (2) times the design base width of ditch either side of centerline of drainage ditch (measured along the centerline of utility) unless the existing base width is greater than the design bases width. If the existing base width is greater than the design with, the depth is to extend to a point two (2) times the existing width.
 - The rate of slope for transition from normal utility laying depth of crossings of drainage ditches shall not be steeper than 4:1.
 - d. If such ditch crossings occur at points of outlets of Drainage District or private tile lines or within twenty-five feet (25') of said outlets, such outlets must be relocated to a point not less than twenty-five feet (25') from such crossings. Such relocations shall be at the expense of the Applicant and as directed by the representative of the Drainage District.


- 14. CROSSING OF DRAINAGE DISTRICT TILE LINES. Utility crossings shall be constructed as follows, as directed by the designated representative of the Drainage District:
 - All proposed installations must be placed under the existing Drainage District tile lines. These
 requirements may be waived only upon the review by and approval of the designated representative of
 the Drainage District. Such waiver must be in writing.
 - b. A minimum of one foot (1') clearance below existing Drainage District facilities must be maintained.
 - c. At all crossings of Drainage District tile lines with the proposed utility, one of the following must be used:
 - Replace Drainage District tile with reinforced concrete pipe of same or larger diameter than existing tile. Concrete pipe to be 2,000 D strength (lowa Department of Transportation approved) with standard tongue and groove joints. Pipe to have a minimum of three (3) bolt-type connectors at each joint.
 - ii. Replace Drainage District tile with cathodic protected corrugated metal pipe. Diameter of corrugated metal pipe to be a minimum of two inches (2") larger than outside diameter of tile line being replaced. (Specifications regarding gage, cathodic protection and other details to be subject to review and approval.)
 - iii. Dual wall plastic with specific approval of Drainage District representative.
 - iv. Bore new utility installation; maintain existing tile in an undisturbed state.
 - d. The length of tile to be replaced by any of the above alternates is as follows
 - Eight-inch (8") tile and smaller: Six feet (6") either side of centerline of proposed installation, measured at right angles to the centerline of installation.
 - Ten inch (10") tile and larger: Ten feet (10") either side of centerline of proposed installation, measured at right angles to the centerline of installation.
 - At all crossings of Drainage District tile lines where the Drainage District and private tile lines are damaged by the construction, maintenance or repair of Applicants installation shall be repaired as directed by the Drainage Districts designated representative.
- This permit is subject to existing regulations and statutes of the State of Iowa and future regulations, which may be promulgated or enacted.
- 16. This application is subject to revocation by Hardin County, if in its judgment it is necessary for legitimate purposes. In such event, written notice shall be provided to permit holder.
- 17. Applicant agrees to pay all other legitimate costs, fees and expenses associated with its crossing of the Drainage District facility, including but not limited to, publication costs, engineering costs and legal service costs. Said costs will be paid within thirty (30) days of the mailling of the statements to the Applicant.
- 18. Applicant agrees to provide a copy of as-built plan of the utility route and location, showing route changes that may have taken place during construction.
- 19. Applicant agrees to include a copy of these requirements to all bidding specifications; or if the construction and installation contract has been let by the time this permit is approved, Applicant agrees to provide a copy of these requirements to the contractor and to advise them that they are bound by the terms of these requirements.



PRIOR TO CONSTRUCTION:

CALL 811 FOR LOCATION OF UNDERGROUND TELEPHONE, ELECTRIC, GAS MAINS, CABLE TELEVISION AND OTHER UTILITIES

EXISTING UNDERGROUND AND OVERHEAD UTILITIES AND DRAINAGE STRUCTURES HAVE BEEN PLOTTED FROM AVAILABLE INFORMATION AND THEREFORE, THEIR LOCATIONS MUST BE CONSIDERED APPROXIMATE ONLY. IT IS THE RESPONSIBILITY OF THE INDIVIDUAL CONTRACTORS TO EXACTLY LOCATE AND PROTECT EACH EXISTING UTILITY BEFORE AND DURING ACTUAL CONSTRUCTION. CONSTRUCTION SHALL MEET LOCAL PERMITTING JURISDICTIONS STANDARD CONSTRUCTION SPECIFICATIONS AND STANDARD PLANS.



r. ments : 04\26\2019

PROJECT NO. SHEET NO.

018–1341 F.1

Date: 4/25/2019 Drawn: RAM Checked: RAM

PROJECT: COVER 2 - BUCKEYE

olsson

///AUREON





PRIOR TO CONSTRUCTION:

CALL 811 FOR LOCATION OF UNDERGROUND TELEPHONE, ELECTRIC, GAS MAINS, CABLE TELEVISION AND OTHER UTILITIES.

EXISTING UNDERGROUND AND OVERHEAD UTILITIES AND DRAINAGE STRUCTURES HAVE BEEN PLOTTED FROM AVAILABLE INFORMATION AND THEREFORE, THEIR LOCATIONS MUST BE CONSIDERED APPROXIMATE ONLY. IT IS THE RESPONSIBILITY OF THE INDIVIDUAL CONTRACTORS TO EXACTLY LOCATE AND PROTECT EACH EXISTING UTILITY BEFORE AND DURING ACTUAL CONSTRUCTION. CONSTRUCTION SHALL MEET LOCAL PERMITTING

JURISDICTIONS STANDARD
CONSTRUCTION SPECIFICATIONS
AND STANDARD PLANS.

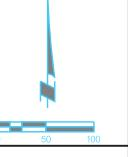


018-1341 Date: 4/25/2019

PROJECT: COVER 2 - BUCKEYE

olsson

///AUREON





UNDERGROUND TELEPHONE, ELECTRIC, GAS MAINS, CABLE TELEVISION AND OTHER UTILITIES.

EXISTING UNDERGROUND AND OVERHEAD UTILITIES AND DRAINAGE STRUCTURES HAVE BEEN PLOTTED FROM AVAILABLE INFORMATION AND THEREFORE, THEIR LOCATIONS MUST BE CONSIDERED APPROXIMATE ONLY. IT IS THE RESPONSIBILITY OF THE INDIVIDUAL CONTRACTORS TO EXACTLY LOCATE AND PROTECT EACH EXISTING UTILITY BEFORE AND DURING ACTUAL CONSTRUCTION. CONSTRUCTION SHALL MEET

LOCAL PERMITTING JURISDICTIONS STANDARD CONSTRUCTION SPECIFICATIONS AND STANDARD PLANS.



 PROJECT NO.
 SHEET NO.

 018-1341
 F.3

 Date: 4/25/2019
 Drawn: RAM Checked: RAM Check

PROJECT: COVER 2 - BUCKEYE

olsson

///AUREON





PRIOR TO CONSTRUCTION:

CALL 811 FOR LOCATION OF UNDERGROUND TELEPHONE, ELECTRIC, GAS MAINS, CABLE TELEVISION AND OTHER UTILITIES.

EXISTING UNDERGROUND AND OVERHEAD UTILITIES AND DRAINAGE STRUCTURES HAVE BEEN PLOTTED FROM AVAILABLE INFORMATION AND THEREFORE, THEIR LOCATIONS MUST BE CONSIDERED APPROXIMATE ONLY. IT IS THE RESPONSIBILITY OF THE INDIVIDUAL CONTRACTORS TO EXACTLY LOCATE AND PROTECT EACH EXISTING UTILITY BEFORE AND DURING ACTUAL CONSTRUCTION.

LOCAL PERMITTING
JURISDICTIONS STANDARD
CONSTRUCTION SPECIFICATIONS
AND STANDARD PLANS.



FIBER DESIGN

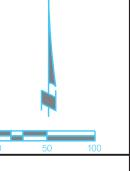
USEH: rmeints DATE: 04\26\2019

018-1341 Date: 4/25/2019

PROJECT: COVER 2 - BUCKEYE

olsson

///AUREON





PRIOR TO CONSTRUCTION:

UNDERGROUND TELEPHONE, ELECTRIC, GAS MAINS, CABLE TELEVISION AND OTHER UTILITIES.

EXISTING UNDERGROUND AND OVERHEAD UTILITIES AND DRAINAGE STRUCTURES HAVE BEEN PLOTTED FROM AVAILABLE INFORMATION AND THEREFORE, THEIR LOCATIONS MUST BE CONSIDERED APPROXIMATE ONLY. IT IS THE RESPONSIBILITY OF THE INDIVIDUAL CONTRACTORS TO EXACTLY LOCATE AND PROTECT EACH EXISTING UTILITY BEFORE AND DURING ACTUAL CONSTRUCTION. CONSTRUCTION SHALL MEET LOCAL PERMITTING

JURISDICTIONS STANDARD CONSTRUCTION SPECIFICATIONS AND STANDARD PLANS.



018-1341 Date: 4/25/2019 RAM GTS

PROJECT: COVER 2 - BUCKEYE

olsson

///AUREON





PRIOR TO CONSTRUCTION:

CALL 811 FOR LOCATION OF UNDERGROUND TELEPHONE, ELECTRIC, GAS MAINS, CABLE TELEVISION AND OTHER UTILITIES.

EXISTING UNDERGROUND AND OVERHEAD UTILITIES AND DRAINAGE STRUCTURES HAVE BEEN PLOTTED FROM AVAILABLE INFORMATION AND THEREFORE, THEIR LOCATIONS MUST BE CONSIDERED APPROXIMATE ONLY. IT IS THE RESPONSIBILITY OF THE INDIVIDUAL CONTRACTORS TO EXACTLY LOCATE AND PROTECT EACH EXISTING UTILITY BEFORE AND DURING ACTUAL CONSTRUCTION. CONSTRUCTION SHALL MEET

LOCAL PERMITTING JURISDICTIONS STANDARD CONSTRUCTION SPECIFICATIONS AND STANDARD PLANS.



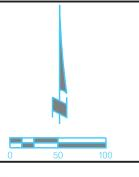
MATCH

018-1341 Date: 4/25/2019

PROJECT: COVER 2 - BUCKEYE

olsson

///AUREON





PRIOR TO CONSTRUCTION:

UNDERGROUND TELEPHONE, ELECTRIC, GAS MAINS, CABLE TELEVISION AND OTHER UTILITIES.

EXISTING UNDERGROUND AND OVERHEAD UTILITIES AND DRAINAGE STRUCTURES HAVE BEEN PLOTTED FROM AVAILABLE INFORMATION AND THEREFORE, THEIR LOCATIONS MUST BE CONSIDERED APPROXIMATE ONLY. IT IS THE RESPONSIBILITY OF THE INDIVIDUAL CONTRACTORS TO EXACTLY LOCATE AND PROTECT EACH EXISTING UTILITY BEFORE AND DURING ACTUAL CONSTRUCTION. CONSTRUCTION SHALL MEET

LOCAL PERMITTING JURISDICTIONS STANDARD CONSTRUCTION SPECIFICATIONS AND STANDARD PLANS.

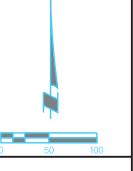


Date: 4/25/2019

PROJECT: COVER 2 - BUCKEYE

olsson

///AUREON





PRIOR TO CONSTRUCTION:

UNDERGROUND TELEPHONE, ELECTRIC, GAS MAINS, CABLE TELEVISION AND OTHER UTILITIES.

EXISTING UNDERGROUND AND OVERHEAD UTILITIES AND DRAINAGE STRUCTURES HAVE BEEN PLOTTED FROM AVAILABLE INFORMATION AND THEREFORE, THEIR LOCATIONS MUST BE CONSIDERED APPROXIMATE ONLY. IT IS THE RESPONSIBILITY OF THE INDIVIDUAL CONTRACTORS TO EXACTLY LOCATE AND PROTECT EACH EXISTING UTILITY BEFORE AND DURING ACTUAL CONSTRUCTION. CONSTRUCTION SHALL MEET LOCAL PERMITTING



PROJECT NO. SHEET NO.

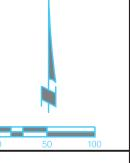
018–1341 F.8

Date: 4/25/2019 Drawn: RAM Checked: RAM Appropriate CTS

PROJECT: COVER 2 - BUCKEYE

olsson

///AUREON





PRIOR TO CONSTRUCTION:

CALL 811 FOR LOCATION OF UNDERGROUND TELEPHONE, ELECTRIC, GAS MAINS, CABLE TELEVISION AND OTHER UTILITIES.

EXISTING UNDERGROUND AND OVERHEAD UTILITIES AND DRAINAGE STRUCTURES HAVE BEEN PLOTTED FROM AVAILABLE INFORMATION AND THEREFORE, THEIR LOCATIONS MUST BE CONSIDERED APPROXIMATE ONLY. IT IS THE RESPONSIBILITY OF THE INDIVIDUAL CONTRACTORS TO EXACTLY LOCATE AND PROTECT EACH EXISTING UTILITY BEFORE AND DURING ACTUAL CONSTRUCTION. CONSTRUCTION SHALL MEET LOCAL PERMITTING

JURISDICTIONS STANDARD
CONSTRUCTION SPECIFICATIONS
AND STANDARD PLANS.

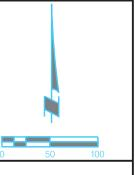


018-1341 Date: 4/25/2019

PROJECT: COVER 2 - BUCKEYE

olsson

///AUREON





PRIOR TO CONSTRUCTION:

UNDERGROUND TELEPHONE, ELECTRIC, GAS MAINS, CABLE TELEVISION AND OTHER UTILITIES.

EXISTING UNDERGROUND AND OVERHEAD UTILITIES AND DRAINAGE STRUCTURES HAVE BEEN PLOTTED FROM AVAILABLE INFORMATION AND THEREFORE, THEIR LOCATIONS MUST BE CONSIDERED APPROXIMATE ONLY. IT IS THE RESPONSIBILITY OF THE INDIVIDUAL CONTRACTORS TO EXACTLY LOCATE AND PROTECT EACH EXISTING UTILITY BEFORE AND DURING ACTUAL CONSTRUCTION. CONSTRUCTION SHALL MEET LOCAL PERMITTING

JURISDICTIONS STANDARD CONSTRUCTION SPECIFICATIONS AND STANDARD PLANS.



PROJECT NO. SHEET NO.

018–1341 F.10

Date: 4/25/2019 Checked: RAM Checked: RAM Appropriate CTS

PROJECT: COVER 2 - BUCKEYE

olsson

///AUREON





PRIOR TO CONSTRUCTION:

CALL 811 FOR LOCATION OF UNDERGROUND TELEPHONE, ELECTRIC, GAS MAINS, CABLE TELEVISION AND OTHER UTILITIES.

EXISTING UNDERGROUND AND OVERHEAD UTILITIES AND DRAINAGE STRUCTURES HAVE BEEN PLOTTED FROM AVAILABLE INFORMATION AND THEREFORE, THEIR LOCATIONS MUST BE CONSIDERED APPROXIMATE ONLY. IT IS THE RESPONSIBILITY OF THE INDIVIDUAL CONTRACTORS TO EXACTLY LOCATE AND PROTECT EACH EXISTING UTILITY BEFORE AND DURING ACTUAL CONSTRUCTION.

LOCAL PERMITTING
JURISDICTIONS STANDARD
CONSTRUCTION SPECIFICATIONS
AND STANDARD PLANS.



FIBER DESIGN

USER: meints DATE: 04/26/2019

Date: 4/25/2019

PROJECT: COVER 2 - BUCKEYE

olsson

///AUREON







UNDERGROUND TELEPHONE, ELECTRIC, GAS MAINS, CABLE TELEVISION AND OTHER UTILITIES

EXISTING UNDERGROUND AND OVERHEAD UTILITIES AND DRAINAGE STRUCTURES HAVE BEEN PLOTTED FROM AVAILABLE INFORMATION AND THEREFORE, THEIR LOCATIONS MUST BE CONSIDERED APPROXIMATE ONLY. IT IS THE RESPONSIBILITY OF THE INDIVIDUAL CONTRACTORS TO EXACTLY LOCATE AND PROTECT EACH EXISTING UTILITY BEFORE AND DURING ACTUAL CONSTRUCTION. CONSTRUCTION SHALL MEET LOCAL PERMITTING

JURISDICTIONS STANDARD CONSTRUCTION SPECIFICATIONS AND STANDARD PLANS.



Date: 4/25/2019

PROJECT: COVER 2 - BUCKEYE

olsson

///AUREON







PRIOR TO CONSTRUCTION:

UNDERGROUND TELEPHONE, ELECTRIC, GAS MAINS, CABLE TELEVISION AND OTHER UTILITIES.

EXISTING UNDERGROUND AND OVERHEAD UTILITIES AND DRAINAGE STRUCTURES HAVE BEEN PLOTTED FROM AVAILABLE INFORMATION AND THEREFORE, THEIR LOCATIONS MUST BE CONSIDERED APPROXIMATE ONLY. IT IS THE RESPONSIBILITY OF THE INDIVIDUAL CONTRACTORS TO EXACTLY LOCATE AND PROTECT EACH EXISTING UTILITY BEFORE AND DURING ACTUAL CONSTRUCTION. CONSTRUCTION SHALL MEET

LOCAL PERMITTING JURISDICTIONS STANDARD CONSTRUCTION SPECIFICATIONS AND STANDARD PLANS.



FIBER DESIGN

SHEET

MATCH

PROJECT NO. SHEET NO.

018–1341 F.13

Date: 4/25/2019 Drawn: RAM Checked: RAM

Herr Scale 1: 100 Approprie: GTS

PROJECT: COVER 2 - BUCKEYE

olsson

///AUREON








PRIOR TO CONSTRUCTION:

CALL 811 FOR LOCATION OF UNDERGROUND TELEPHONE, ELECTRIC, GAS MAINS, CABLE TELEVISION AND OTHER UTILITIES.

EXISTING UNDERGROUND AND OVERHEAD UTILITIES AND DRAINAGE STRUCTURES HAVE BEEN PLOTTED FROM AVAILABLE INFORMATION AND THEREFORE, THEIR LOCATIONS MUST BE CONSIDERED APPROXIMATE ONLY. IT IS THE RESPONSIBILITY OF THE INDIVIDUAL CONTRACTORS TO EXACTLY LOCATE AND PROTECT EACH EXISTING UTILITY BEFORE AND DURING ACTUAL CONSTRUCTION.

CONSTRUCTION SHALL MEET LOCAL PERMITTING
JURISDICTIONS STANDARD
CONSTRUCTION SPECIFICATIONS
AND STANDARD PLANS.





PROJECT NO. SHEET NO.

018–1341 F.14

Date: 4/25/2019 Drawn: RAM Checked: RAM

PROJECT: COVER 2 - BUCKEYE

olsson

///AUREON







PRIOR TO CONSTRUCTION:

CALL 811 FOR LOCATION OF UNDERGROUND TELEPHONE, ELECTRIC, GAS MAINS, CABLE TELEVISION AND OTHER UTILITIES.

EXISTING UNDERGROUND AND OVERHEAD UTILITIES AND DRAINAGE STRUCTURES HAVE BEEN PLOTTED FROM AVAILABLE INFORMATION AND THEREFORE, THEIR LOCATIONS MUST BE CONSIDERED APPROXIMATE ONLY. IT IS THE RESPONSIBILITY OF THE INDIVIDUAL CONTRACTORS TO EXACTLY LOCATE AND PROTECT EACH EXISTING UTILITY BEFORE AND DURING ACTUAL CONSTRUCTION. CONSTRUCTION SHALL MEET LOCAL PERMITTING

JURISDICTIONS STANDARD
CONSTRUCTION SPECIFICATIONS
AND STANDARD PLANS.





HARDIN COUNTY Employee Change of Status Report

Please enter the following change	(s) as of			
Name: Samuel Shindelar		Department: _	Secondary Roads	
Address:		Position: Sea	asonal Laborer	
		Salary/Hourly	Rate: \$11/hour	
City State	Zip Code			
Fund: 20000 - Secondary Roa	ad Fund			
Status: Full-time	Permanent Part-time	▼ Temporary/Seaso	onal Part-time	
Reason of Change:				
Hired Resi	ignation			
Promotion Reti	rement			
Demotion Layo				
<u> </u>	charge			
Leave of Absence	Dates			
Other: Employee will be on ar		asis		
Dates of Employment:5/22/20	017 to	Last Day of V	Work	
Beyond the last day of work, the f		` **		
,	S	1 /	From To	
Authorized by:	ed Official or Department Hea	.a	Date	
Electi	ed Official or Department Hea	d	Date	
Authorized by:				
	Board of Supervisors		Date	



HARDIN COUNTY Employee Change of Status Report

Please enter the followin	g change(s) as	of	5/1/2019 Date	_			
Name: Benjamin Star	nish			Departmen	t: Secoi	ndary Road	S
Address:				Position: _S	Seasona	l Laborer	
				Salary/Hou	rly Rate:	\$11/hour	
City	State		Zip Code				
Fund: 20000 - Secon	dary Road F	und		<u> </u>			
Status: Full-time	Perm	nanent l	Part-time	▼ Temporary/Se	asonal Pa	rt-time	
Reason of Change:							
X Hired	Resignati	on					
Promotion	Retireme	nt					
Demotion	Layoff						
Pay Increase	Discharge	e					
Leave of Absence							
Other: Employee will		ates call/se	asonal bas	sis			
Dates of Employment: _	5/13/19 From	to	То	Last Day o	of Work _		
Beyond the last day of w							
, ,	•	C		1 /	Fron	n	То
Authorized by:		cial or De	partment Head		_	Date	
			_				
Authorized by:	Roat	d of Supe	rvisors			Date	
	Dour	a or supe	1.15015			Date	

Resolution to Revise Hardin County 2019 Five Year Road Program

Resolution No. 0.1

Unforeseen circumstances have arisen since adoption of the approved Secondary Road Construction Program, and previous revisions, requiring changes to the sequence, funding and timing of the proposed work plan,

The Board of Supervisors of Hardin County, Iowa, in accordance with Iowa Code section 309.22, initiates and recommends modification of the following project(s) in the accomplishment year (State Fiscal Year 2019), for approval by the Iowa Department of Transportation (Iowa DOT), per Iowa Code 309.23 and Iowa DOT Instructional Memorandum 2.050.

The following approved Priority Year projects shall be ADVANCED to the Program's Accomplishment year:

Project Number Local ID	Project Location Description of work	AADT Length	Type Work Fund basis	Prior FY	Accomplish Year \$1000's of de	ollars)
TPMS#		NBIS#	Tunu basis		New amount	Net change
FM-C042(103)55-42	Various Granular FM Routes		Granular			
Rock Resurfacing TPMS ID: 19018	various Granulai I'lvi Routes		FM	2022	\$500	\$500
	Totals	1	1	L	\$500	\$500

Fund ID	Accomplishment year (\$1000's of dollars)			
	Previous Amount	New Amount	Net Change	
Local Funds	\$425	\$425	\$0	
Farm to Market Funds	\$2,200	\$2,700	\$500	
Special Funds	\$0	\$0	\$0	
Federal Aid Funds	\$0	\$0	\$0	
SWAP Funds	\$3,350	\$3,350	\$0	
Total construction cost (All funds)	\$5,975	\$6,475	\$500	
Local 020 Construction cost totals (Local Funds + BROS-8J FA funds)	\$425	\$425	\$0	

Recommended:	
Date	County Engineer
Approved:	
Date	Chair Board of Supervisors
Attested:	
foregoing to be a true and exact copy of a	and for Hardin County, Iowa, do hereby certify the above and a resolution passed and approved by the Board of Supervisors of on the day of,
	County Auditor

LETTING DATE MAY 21, 2019

PROJECT NUMBER: FM-CO42(103)--55-42

IOWA DEPARTMENT OF TRANSPORTATION

HIGHWAY DIVISION

PLANS OF PROPOSED IMPROVEMENT ON THE

FARM TO MARKET SYSTEM HARDIN COUNTY

GRANULAR SURFACING OF ROADWAY

VARIOUS FARM TO MARKET ROUTES IN HARDIN COUNTY

REFER TO THE PROPOSAL FORM FOR LIST OF APPLICABLE SPECIFICATIONS.

PROJECT TRAFFIC CONTROL PLAN

THIS ROAD WILL BE OPEN TO THROUGH TRAFFIC DURING CONSTRUCTION. LOCAL TRAFFIC TO ADJACENT PROPERTIES WILL BE MAINTAINED AS PROVEDED IN ARTICLE 1107.08 OF THE CURRENT STANDARD SPECIFICATIONS.

	INDEX OF SHEETS
NO.	DESCRIPTION
1	TITLE SHEET
2	MAP AND GENERAL NOTES

	MILEAGE SUMMARY	
DIV.	LOCATION	MILES
	VARIOUS FARM TO MARKET ROUTES	128.51
	TOTAL PROJECT	128.51

ESTIMATED QUANTITIES							
TEM NO.	ITEM CODE	ITEM	UNIT	TOTAL	AS BUILT		
1	2312-8260051	GRANULAR SURFACING ON ROAD, CL A CRUSHED STONE	TON	38,553.0			



LOCATION MAP CAN BE FOUND ON SHEET 2.

Renee McClellan	Chairperson
Lance Granzow	
BJ Hoffman	
Approv	ed Board of Supervisors

	PROFESSIONAL	I he or u Lice
	TAYLOR CASEY ROLL 23210	Sig
П	23210 /3/	Prin
	* 1 0 V *	Му
٦		Pa

ereby certify that this engineering document was prepared by me under my direct personal supervision and that I am a duly ensed Professional Engineer under the laws of the State of lowar

Taylor Casey Roll

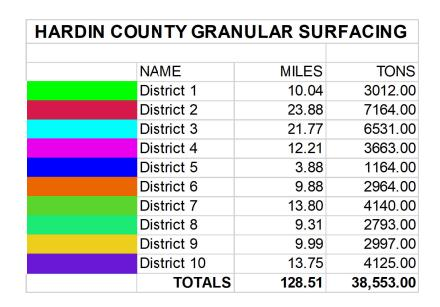
y license renewal date is: December 31, 2019 ages or sheets covered by this seal: Sheets 1 thru 2

HARDIN COUNTY

PROJECT NUMBER: FM-CO42(103)--55-42

SHEET 1 OF 2





GENERAL NOTES

CRUSHED STONE SHALL BE CLASS A QUALITY FOR FREEZE-THAW ABRASION RESISTANCE, AND CLAY LUMPS/FRIABLE PARTICLES IN ACCORDANCE WITH ARTICLE 4120.04. SEE MODIFIED GRADATION SHEET.

APPLICATION RATE FOR GRANULAR SURFACING IS NO LESS THAN 300 TONS PER MILE. HARDIN COUNTY WILL FURNISH PERSONNEL TO COLLECT SCALE TICKETS FROM DRIVERS AND MARK OUT THE LENGTH OF ROADWAY TO BE COVERED.

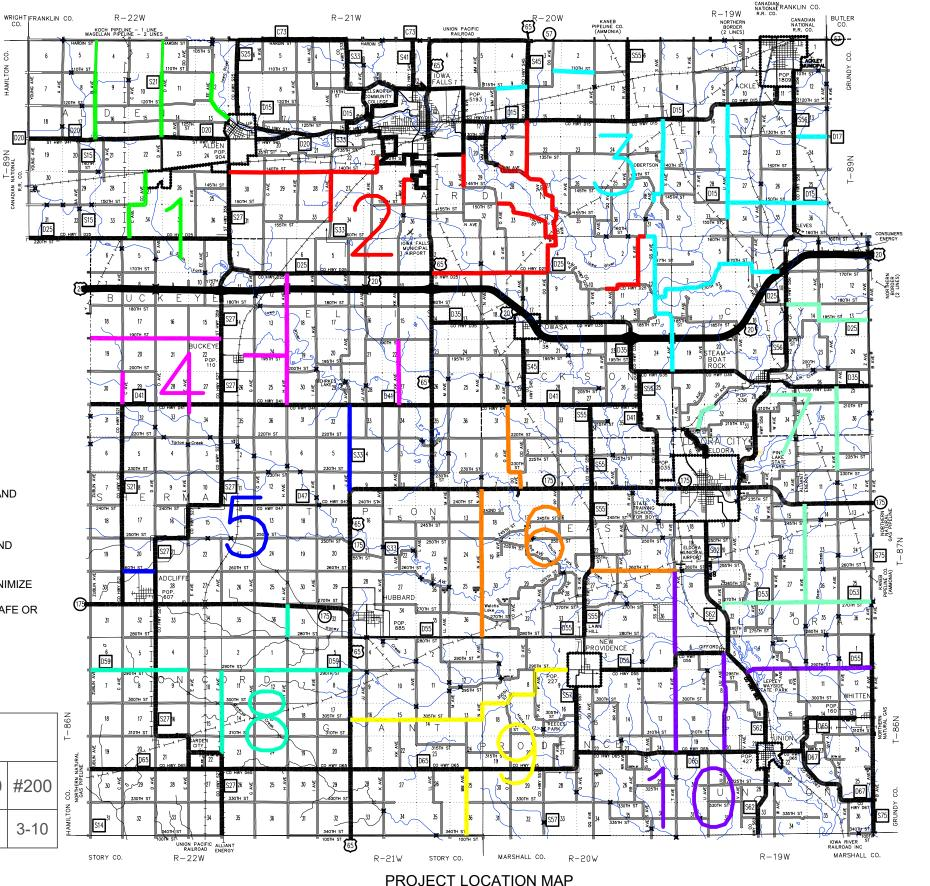
CONTRACTOR SHALL FURNISH, DELIVER, AND DUMP ON COLORED HIGHLIGHTED ROADS.
GRANULAR SURFACING SHALL BE DUMPED AS INSTRUCTED BY THE ENGINEER SO AS TO MINIMIZE THE EFFORT REQUIRED TO SPREAD AND INCORPORATE ON THE ROADWAY.

HARDIN COUNTY MAY REJECT CONTRACTOR'S EQUIPMENT OR PERSONNEL IF DEEMED UNSAFE OR INCAPABLE OF QUALITY WORKMANSHIP.

MATERIAL WILL BE BLADED BY COUNTY FORCES.

IT IS THE CONTRACTING AUTHORITY'S INTENTION THAT THIS ROCK BE PLACED AS SOON AS POSSIBLE AFTER THE LETTING.

COUNTY GRADATION SPECS. (PERCENT PASSING)											
1 ½"	1"	<u>3</u> " 4	<u>1</u> "	<u>3</u> "	#4	#8	#16	#30	#50	#100	#200
100		70-90				10-40					3-10



RESOLUTION FOR ROAD VACATION PUBLIC HEARING

Hardin County

Resolution No
<u>WHEREAS</u> , A request has been filed with the Hardin County Engineer asking that action be taken to vacate and close a section of Hardin County Secondary Road, described as follows:
A portion of U Avenue, originally established on the 12 th of July, 1870 (Road Record Book 1, Page 348) as Hallett Road, lying in Section 8, T-86N, R19W, Union Township of Hardin County, Iowa. The intention of this road vacation is the portion of the roadway commencing at the North Right-of-Way line of 300 th Street, thence running in a Northerly direction approximately one half mile to the W ¼ of Section 8, T-86N, R-19W, Union Township, Hardin County, Iowa.
NOW, THEREFORE BE IT RESOLVED that a hearing on the proposed vacation will be held in the Conference Room, Hardin County Courthouse, Eldora, Iowa 50627 at 10:05 A.M. on the 22 nd Day of May, 2019 in accordance with Iowa Code Chapter 306.
Renee McClellan, Chairperson
Hardin County Board of Supervisors

DATE: _____

Jessica Lara, Hardin County Auditor



HARDIN COUNTY COURTHOUSE 1215 EDGINGTON AVE. ELDORA, IA 50627

HARDIN COUNTY Employee Change of Status Report



LIADDIN	COLINITY	AHDITOD
	THE RESERVE	ALM W. 17 AD

Please enter the following change(s) as of	04/29/2019 Date	-	HARDIN COUN	TY AUDITOR
Name: Brennen Reysack		Department: _	Conservation	
Address:		Position: Cor	nservation Tech	<u> </u>
		Salary/Hourly	Rate: \$17.31/H	lr
City State	Zip Code			
Fund: 0001-22-6110-000-10004				
Status:	t Part-time	Temporary/Season	nal Part-time	
Reason of Change:				
⊠ Hired ☐ Resignation				
Promotion Retirement				
Demotion Layoff				
Pay Increase Discharge				
Leave of Absence				
Other: Brennen's first day was Monday	April 29, 2019	9		
Dates of Employment: to	То	Last Day of W	/ork	
Beyond the last day of work, the following va	acation time wa	as (or will be paid):	to	
			From	То
Authorized by: Wesley Wie	ia		04/29	12019
Elected Official or E	Department Head		Dat	e
Authorized by: Board of Sup	pervisors		Dat	e

PROCLAMATION

Mental Health Month – May, 2019

WHEREAS, mental health is essential to everyone's overall health and well-being; and

WHEREAS, mental illnesses are real and prevalent in our nation, and half of us will have a mental health diagnosis at some point in our lives; and

WHEREAS, all Americans experience times of difficulty and stress in their lives, and should feel comfortable in seeking help and support to manage these times; and

WHEREAS, engaging in prevention, early identification, and early intervention are effective ways to reduce the burden of mental illnesses as they reduce the burden of other chronic conditions; and

WHEREAS, there is a strong body of research that identifies behavioral risks and supports specific tools that all Americans can use to better handle challenges, and protect their health and well-being; and

WHEREAS, with effective treatment, all individuals with mental illness-even serious mental illnesses- can make progress toward recovery and lead full, productive lives; and

WHEREAS, each business, school, government agency, healthcare provider, organization and citizen has a responsibility to promote mental health and wellbeing for all,

THEREFORE, the Hardin County Board of Supervisors hereby proclaims May 2019 as Mental Health Month in Hardin County. The Board of Supervisors calls upon all citizens, government agencies, public and private institutions, businesses, and schools in Hardin County to recommit to increasing awareness and understanding of mental health, and the need for appropriate and accessible services for all people who have mental illnesses.

Chair, Board of Supervisors	Date

HARDIN COUNTY'S POLICY

FOR PUBLIC COMMENT

- The "Public Comments" section of the agenda is your opportunity to address items not on the agenda. A speaker may speak to one (1) issue per meeting for a maximum of three (3) minutes. Official action cannot be taken by the Board at that time, but may be placed on a future agenda or referred to the appropriate department. Keep items germane and refrain from personal or slanderous remarks.
- 2. The public may address any item on the agenda after recognition by the Chair. State your name, address, and group affiliation (if appropriate). You may speak one (1) time for a maximum of three (3) minutes.

Adopted this 1st day of July, 2009.

HARDIN COUNTY BOARD OF SUPERVISORS

Vim Johnson, Chair

Erv Miller, Member

Ens Miller

Ed Bear, Member